#### Cover Sheet (NOAA Form 76-35A)

#### NOAA FORM 76-35A

U.S. DEPARTMENT OF COMMERCE
NATIONAL OCEANIC AND ATMOSPHERIC ADMINISTRATION
NATIONAL OCEAN SERVICE

## Data Acquisition and Processing Report

| T (S LIVEDOODADINO  |  |  |  |  |
|---|--|--|--|--|
| Type of Survey HYDROGRAPHIC   |  |  |  |  |
| Field No M-L906-KR-08   |  |  |  |  |
| Registry No. H11875, H11876, H11877, H11878, H11879, H11880, H11881, H11882, H11883, H11891, H11950, H11951, H11952, H11953 |  |  |  |  |
| LOCALITY  |  |  |  |  |
| State CALIFORNIA  |  |  |  |  |
| General Locality Pacific Ocean - Southern California  |  |  |  |  |
| Sublocality Areas Extending from Point Arguello to Ocean Beach  |  |  |  |  |
|   |  |  |  |  |
|   |  |  |  |  |
| 2008  |  |  |  |  |
| CHIEF OF PARTY  |  |  |  |  |
| DEAN MOYLES   |  |  |  |  |
| LIBRARY & ARCHIVES  |  |  |  |  |
| DATE  |  |  |  |  |

☆U.S. GOV. PRINTING OFFICE: 1985—566-054

#### Title Sheet (NOAA Form 77-28)

| NOAA FORM 77-28 U.S. DEPARTMENT OF COMMERCE  | REGISTER NO.   |
|--|--|
| (11-72) NATIONAL OCEANIC AND ATMOSPHERIC ADMINISTRATION  |  |
| HYDROGRAPHIC TITLE SHEET   | H11875, H11876, H11877, H11878, H11879,<br>H11880, H11881, H11882, H11883, H11891,<br>H11950, H11951, H11952, H11953 |
| INSTRUCTIONS – The Hydrographic Sheet should be accompanied by this form, filled in as completely as possible, when the sheet is forwarded to the Office                                   | FIELD NO.  |
| State <u>CALIFORNIA</u>  |  |
| General Locality Pacific Ocean - Southern California   |  |
| Locality Areas extending from Point Arguello to Ocean Beach  |  |
| Scale NA Date of Survey 0  | 5/04/08 - 09/05/08   |
| Instructions dated July 7, 2008 Project No. M-L9   | 06-KR-08   |
| Vessel <u>F/V PACIFIC STAR (556510)</u> , R/V R2 (623241), R/V D2 (647782), R/V (CF4540NB)   |  |
| Chief of party DEAN MOYLES   |  |
| Surveyed by <u>ORTHMANN, MOYLES, REYNOLDS, BRIGGS, GILL, MOUNT, BARROW, TODD, TIDEY, TIXIER, STEWART, CAMERON, ET AL</u>   | FARLEY, POECKERT, ZURITA,  |
| Soundings taken by echo sounder, hand lead, pole <u>RESON SEABAT 7125 (R2, DMOUNT, LOCATOR POLL MOUNT)</u> , RESON SEABAT 8111 (PACIFIC STAIMOUNT), RESON SEABAT 8125 (LOCATOR POLL MOUNT) | R HULL MOUNT, LOCATOR POLL   |
| Graphic record scaled by FUGRO PELAGOS, INC. PERSONNEL   |  |
| Graphic record checked by FUGRO PELAGOS, INC. PERSONNEL  |  |
| Protracted by N/A Automated plot by  | HP DESIGN JET 500  |
| Verification by  |  |
| Soundings in METERS at MLLW  |  |
| REMARKS: The purpose of this work is to provide NOAA with modern and ac in Southern California from Point Arguello to Ocean Beach  | ccurate hydrographic survey data for the area  |
| ALL TIMES ARE RECORDED IN UTC.   |  |
|  |  |
| FUGRO PELAGOS INC.   |  |
| 3738 RUFFIN ROAD   |  |
| SAN DIEGO, CA 92123  |  |



#### A – Equipment

The vessels F/V Pacific Star (with launches R2 and D2), R/V Quicksilver, and R/V Locator acquired all sounding data for this project. The equipment list and vessel descriptions are included in Appendices I and II.

#### SOUNDING EQUIPMENT

The F/V Pacific Star was equipped with a hull mounted Reson SeaBat 7125 dual-frequency multibeam echosounder system during the M-L906-KR-08 project. The Reson 7125 system operates at two user-selectable frequencies of 400 or 200 kHz. The system forms 256 or 512 beams at a spacing of 0.5° (across-track) in 400 kHz mode and 256 beams at a spacing of 1° (across-track) in 200 kHz mode, with a maximum swath width of 128°. It also allows the operator to select equi-angle or equi-distant beam spacing. Various combinations of these modes of operation were used during this project. The selection of these modes as well as range scale, gain, power level, ping rates, etc. were a function of water depth and data quality and were noted on the survey line logs (see Separate 1.)

The F/V Pacific Star was also equipped with a hull mounted Reson SeaBat 8111 multibeam echosounder system for surveying deeper portions of the survey areas. The Reson 8111 system operates at a frequency of 100 kHz and forms 101 beams at a spacing of 1.5° (across-track), with a maximum swath coverage of 150°. Sonar settings such as range scale, gain, power level, ping rates, etc. were a function of water depth and data quality and we noted on the survey line logs (Separate 1).

The R/V R2 (a Pacific Star launch) was equipped with a hull mounted Reson SeaBat 7125 dual-frequency multibeam echosounder system during the M-L906-KR-08 project. The Reson 7125 system operates at two user-selectable frequencies of 400 or 200 kHz. The system forms 256 or 512 beams at a spacing of 0.5° (across-track) in 400 kHz mode and 256 beams at a spacing of 1° (across-track) in 200 kHz mode, with a maximum swath width of 128°. It also allows the operator to select equi-angle or equi-distant beam spacing. Various combinations of these modes of operation were used during this project. The selection of these modes as well as range scale, gain, power level, ping rates, etc. were a function of water depth and data quality and were noted on the survey line logs (see Separate 1.)

The R/V D2 (a Pacific Star launch) was equipped with a hull mounted Reson SeaBat 7125 single-frequency multibeam echosounder system during the M-L906-KR-08 project. The Reson 7125 system operates at a frequency of 400 kHz. The system forms 256 or 512 beams at a spacing of 0.5° (across-track) with a maximum swath width of 128°. It also allows the operator to select equi-angle or equi-distant beam spacing. For this project the system operated in 256 beam equi-distant mode. Operating modes as well as range scale, gain, power level, ping rates, etc. were a function of water depth and data quality and were noted on the survey line logs (see Separate 1.)



The R/V Quicksilver was equipped with a hull mounted Reson SeaBat 7125 dual-frequency multibeam echosounder system during the M-L906-KR-08 project. The Reson 7125 system operates at two user-selectable frequencies of 400 or 200 kHz. The system forms 256 or 512 beams at a spacing of 0.5° (across-track) in 400 kHz mode and 256 beams at a spacing of 1° (across-track) in 200 kHz mode, with a maximum swath width of 128°. It also allows the operator to select equi-angle or equi-distant beam spacing. Various combinations of these modes of operation were used during this project. For a limited time this vessel was equipped with two 7125 sonars operating in dual-head mode. The selection of these modes as well as range scale, gain, power level, ping rates, etc. were a function of water depth and data quality and were noted on the survey line logs (see Separate 1.)

The R/V Locator was equipped with a pole mounted Reson SeaBat 7125 dual-frequency multibeam echosounder system during the M-L906-KR-08 project. The Reson 7125 system operates at two user-selectable frequencies of 400 or 200 kHz. The system forms 256 or 512 beams at a spacing of 0.5° (across-track) in 400 kHz mode and 256 beams at a spacing of 1° (across-track) in 200 kHz mode, with a maximum swath width of 128°. It also allows the operator to select equi-angle or equi-distant beam spacing. Various combinations of these modes of operation were used during this project. For a limited time this vessel was equipped with two 7125 sonars operating in dual-head mode. The selection of these modes as well as range scale, gain, power level, ping rates, etc. were a function of water depth and data quality and were noted on the survey line logs (see Separate 1.)

The R/V Locator was also equipped briefly with a pole mounted Reson SeaBat 8111 multibeam echosounder system for surveying deeper portions of the survey areas. The Reson 8111 system operates at a frequency of 100 kHz and forms 101 beams at a spacing of 1.5° (across-track), with a maximum swath coverage of 150°. Sonar settings such as range scale, gain, power level, ping rates, etc. were a function of water depth and data quality and were noted on the survey line logs (Separate 1).

The R/V Locator was also equipped with a pole mounted Reson SeaBat 8125 multibeam echosounder. The Reson 8125 system operates at a frequency of 455 kHz and forms 240 beams at a spacing of 0.5° (across-track), with a maximum swath coverage of 120°. Sonar settings such as range scale, gain, power level, ping rates, etc. were a function of water depth and data quality and were noted on the survey line logs (Separate 1).

The line orientation for the all vessels was generally parallel to the coastline and bathymetric contours in the area. The line spacing depended on the water depth and data quality, with an average spacing of two to three times water depth.

The following table summarizes the sonar models and configurations used on each survey vessel.



**Table 1 – Vessel Sonar Summary** 

| Vessel Sonar Summary       |  |   |                           |                           |  |
|----------------------------|--|---|---------------------------|---------------------------|--|
| Vessel                     | Pacific Star                               | R2  | D2                        | Quicksilver               | Locator  |
| Mount Type                 | Hull                                       | Hull  | Hull                      | Hull                      | Pole   |
| Sonar System(s)            | Reson 7125<br>dual frequency<br>Reson 8111 | Reson 7125<br>single frequency<br>(400 kHz) | Reson 7125 dual frequency | Reson 7125 dual frequency | Reson 7125 dual<br>frequency<br>Reson 8125<br>Reson 8111 |
| Operated in dual-head mode | No   | No  | No                        | Yes, briefly              | Yes, briefly (7125)                                      |

#### SIDE SCAN SONAR

Towed Side Scan Sonar (SSS) operations were not required by this contract. Backscatter and beam imagery snippet data from all multibeam systems were logged and processed separately for the State of California but were not required by NOAA.

#### POSITIONING EQUIPMENT

All vessels were equipped with an Applanix Position and Orientation System for Marine Vessels (POSMV) 320 V4 to calculate positions. Position was determined in real time using a Trimble Zephyr L1/L2 GPS antenna, which was connected to a Trimble BD950 L1/L2 GPS card residing in the POSMV. An Inertial Measurement Unit (IMU) provided velocity values to the POSMV allowing it to compute an inertial position based on DGPS, heading, and motion.

The POSMV was configured to accept differential corrections which were output from a CSI MBX-3 DGPS receiver that was tuned to the closest or strongest USCG DGPS station.

The POSMV controller software's real-time QC displays were monitored throughout the survey to ensure that the positional accuracies specified in the NOS Hydrographic Surveys Specifications and Deliverables were achieved. These include, but are not limited to the following: GPS Status, Position Accuracy, Receiver Status (which included HDOP) and Satellite Status.



#### **SOFTWARE**

#### **Acquisition**

All raw multibeam data for all vessels were collected with Winfrog Multibeam v3.08.23 Winfrog Multibeam ran on Windows XP Pro PCs with a quad-core Intel processors. Data from the Reson 8111 and 8125 sonars were logged in the XTF file format while data from the Reson 7125 sonars were logged in the S7K format. These XTF and S7K files contain all multibeam bathymetry, position, attitude, heading and UTC time stamp data required by CARIS to process the soundings. A separate Winfrog module on the same PC logged all raw POSMV data for post-processing of vessel positions in Applanix POSPac software. Winfrog also provided a coverage display for real time QC and coverage estimation of the acquired data.

WinFrog offers the following display windows for operators to monitor data quality:

- 1. Devices: The Devices window shows the operator which hardware is attached to the PC. It also allows the operator to configure the devices, determine whether they are functioning properly and view received data.
- 2. Graphic: The Graphic window shows navigation information in plan view. This includes vessel position, survey lines, background vector plots and raster charts.
- 3. Vehicle: The Vehicle window can be configured to show any tabular navigation information required. Typically, this window displays position, time, line name, heading, HDOP, speed over ground, distance to start of line, distance to end of line, and distance off line. Many other data items are selectable.
- 4. Calculation: The Calculation window is used to look at specific data items in tabular or graphical format. Operators look here to view the status of the GPS satellite constellation and position solutions.

Applanix POSMV V4 controller software was used to monitor the POSMV system. The software has various displays that allow the operator to check real time position, attitude, and heading accuracies and status. POSMV configuration and calibration, when necessary, was also done using this program.

Fugro Pelagos' MBSurvey Tools v2.00.11.0 was used to aid in file administration and reporting during data acquisition. This program created a daily file that contained survey line, SVP and static draft records. These logs were stored digitally in a database format and later used to create the logsheets in PDF format located in Separate 1.

#### **Processing**

All Soundings were processed using CARIS (Computer Aided Resource Information System) HIPS (Hydrographic Information Processing System) v6.1. HIPS converted the XTF and S7K files to HIPS format, corrected soundings for sound velocity, motion, tide, and vessel offsets, and



was used to examine and reject noisy soundings. HIPS produced the final BASE surfaces as well.

CARIS Notebook v3.0 was used to generate the S57 Feature Files.

ESRI ArcMap 9.3 was utilized for survey planning, reviewing coverage plots, creating fill-in lines and crosslines, and progress sketches.

Applanix POSPac v4.3 and POSPac MMS v5.1 were utilized for post-processing the vessel dual frequency GPS data with simultaneous base station data to calculate higher accuracy positions then those calculated in real time.

MB Survey Tools v2.00.11.0 was used to extract True Heave from POS files in to a text format acceptable to the CARIS Generic Data Parser. This was only utilized when the CARIS Load True Heave routine in HIPS failed to import.

MB Survey Tools allowed processors reviewing the data to track changes and add comments while processing. MB Survey Tools also was used to process all sound velocity profiles and put them into CARIS format.

A complete list of software and versions used on this project is included in Appendix I. Refer to the "2008-NOAAProcessing Procedures" document for a detailed processing routine with procedures used.

#### **B** – Quality Control

In the CARIS Hips Vessel File (HVF), error estimates for all survey sensors were entered. These error estimates were used in CARIS to calculate the Total Propagated Error (TPE) at the 95% confidence interval for the horizontal and vertical components for each individual sounding. The values that were input in the CARIS HVF file for the survey sensors are the specified manufacturer accuracy values and were downloaded from the CARIS website http://www.caris.com/tpe/. The following is a breakdown and explanation on the manufacturer and Fugro Pelagos-derived values used in the error model:

- Navigation a value of 0.10 m was entered for the positional accuracy. This value was selected since all positions were post processed, with all X, Y standard deviations better than 0.10m. Note, however, that this was overridden on most lines by adding RMS directly in to the CARIS lines.
- Gyro/Heading All vessels were equipped with a POSMV 320 V4 and had a baseline <4m, so therefore a value of 0.020 was entered in the HVF per manufacturer specs.
- Heave The heave percentage of amplitude was set to 5% and the Heave was set to 0.05m, as per manufacturer specs.
- Pitch and Roll As per the manufacturer accuracy values, both were set to 0.02 degrees.
- Timing All data were time stamped when created (not when logged) using a single



clock/epoch (Pelagos Precise Timing method). Position, attitude (including TrueHeave) and heading were all time stamped in the POSMV on the UTC epoch. This UTC string was also sent to the Reson processor, via a serial string (ZDA+1 PPS on 7125 systems), to sync the Reson with the POSMV, thus yielding timing accuracies on the order of 1 ms. Therefore a timing error of 0.001 seconds was entered for all sensors on all vessels.

- All vessel and sensor offsets were derived via conventional surveying techniques (Total Station) while the vessels were dry docked. The results yielded standard deviations of 0.005m to 0.010m, vessel and survey dependent.
- Vessel speed set to 0.10 m/s since a POSMV with 50 Hz output rate was in use.
- Loading estimated vessel loading error set to 0.05m. This was the best estimate of how the static draft measured changed through the survey day. In reality the GPSTide method used negates some of this error but it was still entered to factor in some of the GPS altitude error component.
- Draft it was estimated that draft could be measured to within 0.01m to 0.05m, therefore values in this range were entered, vessel dependent. Again, the GPSTide method negates some of this error but it was still entered to factor in some of the GPS altitude error component.
- Delta Draft a values of 0.02m was entered since this was the standard deviation of the PPK GPS processing of the squat-settlement test.
- Tide error was set to 0.10 m. This value was selected since RMS for GPS altitude was typically better than this.
- Sound Speed Values were set to 1 m/s, surface velocity set to 2.5 m/s
- MRU Align StdDev for the Gyro and Roll/Pitch were set to 0.10° since this is the estimated misalignment between the IMU and the vessel reference frame.

Dynamic positioning error root mean squares (RMS) values were also loaded in to each line to give a better error estimate that takes changes in positioning error into account. The files containing the RMS values were created by Applanix POSPac during the GPS post-processing phase.

The calculated vertical and horizontal error or TPE values were then used to create finalized CUBE surfaces that used only soundings meeting or exceeding project accuracy specifications.

An overview of the data processing flow follows:

In order for the XTF and S7K files collected by Winfrog to be used by CARIS, they must be converted to HDCS format using CARIS' XTF or ResonPDS converter routines. Prior to the files being converted, vessel offsets, patch test calibration values, TPE values, delta draft, and static draft were entered into the HVF.

Once converted, the SVP and TrueHeave data were loaded into each line and then the line was SVP corrected in CARIS HIPS. The TPE was then computed for each sounding and the attitude, navigation and bathymetry data for each individual line were examined for noise, as well as to ensure the completeness and correctness of the data set.



A filter settings file was formalized called "60-012.hff". This filter rejected all soundings falling greater than 60° from nadir, and soundings flagged as low quality by the Reson multibeam system. Note that "rejected" does not mean the sounding was deleted – it was instead flagged as bad so that it would not be used in subsequent processing, such as surface creation. Data flagged as rejected due to the angle from nadir parameters did often contain valid data but were flagged to remove noise and speed the processing flow. Valid data were manually reaccepted into the data set occasionally during line and subset editing to fill data gaps.

Filter settings were often modified based open data quality and sonar used, but all filter settings used were noted on each corresponding line log (refer to Separate 1).

Raw POSMV data logged in to a POS file were processed in conjunction with base station data in Applanix POSPac to produce an SBET file containing positioning data that was more accurate then the real time positioning data. These SBETs were loaded in to each line in CARIS HIPS which replaced the real time navigation and GPS altitude data.

CARIS HIPS' GPSTide function was then run to compute a MLLW tide that utilized the GPS altitude, vessel heave, vessel waterline offsets, and VDatum NAD83 to MLLW grids.

The lines were then merged, using the GPSTide option. Combined Uncertainty Bathymetry Estimator (CUBE) surfaces were then created at varying resolutions depending on the depth range. The following depth thresholds were used on this project.

- Depth Threshold: 0 to 22 meters resolution = 0.5 m
- Depth Threshold: 20 to 33 meters resolution = 1 m
- Depth Threshold: 30 to 45 meters resolution = 1.5 m
- Depth Threshold: 40 to 84 meters resolution = 2 m
- Depth Threshold: 80 to 100 meters resolution = 4 m
- Depth Threshold: 90 to 250 meters resolution = 5 m
- Depth Threshold: 230 to 1000 meters resolution = 10 m

Deviations from these thresholds, if any, are detailed in the appropriate DR.

Subsets Tiles (to track area examined) were then created in CARIS HIPS. Adjacent lines of data were examined to identify tidal busts, sound velocity errors, and roll errors, as well as to reject any remaining noise in the data set that adversely affected the CUBE surface.

While examining the data in subset mode soundings were designated wherever the CUBE surface did not adequately depict the shoalest point of a feature. Soundings were designated when they met or exceeded the criteria for designation set forth in the Specifications and Deliverables. Designation ensured they were carried through to the finalized BASE surfaces.

A statistical analysis of the sounding data was conducted via the CARIS Quality Control Report (QCR) routine. Tie lines were run in each sheet and were compared with lines acquired from the



main-scheme lines where applicable. The Quality Control Reports are located in Separate 4.

Sounding data that passed the required quality assurance checks were used in the final BASE surfaces. During final BASE surface creation in CARIS, the S-44 order option "User Defined" was selected, and the values set so that a=0.20 and b=0.01. This constrained the area of influence of soundings to those that passed project specifications.

CARIS Notebook 3.0 (w/SP1) was utilized to produce the S57 feature file. Seabed Area (SBDARE) polygon objects were picked from areas with obvious rocky bottom topography from the BASE surfaces. Meta-Coverage (M\_COV) and Meta-Quality (M\_QUAL) objects were defined as required using the extents of the multibeam BASE surfaces.

#### **C** - Corrections to Soundings

#### **SOUND VELOCITY PROFILES**

Sound velocity casts were performed nominally every two hours. The AML Smart Probes used to determine sound velocities sampled at a rate of ten velocity and pressure observation pairs a second. For each cast, the probes were held at the surface for one to two minutes to achieve temperature equilibrium. The probes were then lowered and raised at a rate of 1 m/s. Between casts, the sound velocity sensors were stored in fresh water to minimize salt-water corrosion and to hold them at ambient water temperatures.

A Brooks Ocean MVP-30 system was used on this project on the F/V Pacific Star. Normally the system was used to collect a set of between three to five sound velocity profiles on a single line, then two hours later another set of profiles, to build a grid of sound velocity profiles. The MVP towfish (which utilized an AML Smart Probe) would free-fall rapidly to just off the seafloor and then be reeled in very slowly (about 0.5 m / second), producing most of its data on the up-cast. When not deployed, the towfish with sound velocity sensor was stored in fresh water to minimize salt-water corrosion and to hold it at ambient water temperatures.

Fugro Pelagos' Multibeam SurveyTools was used to check the profiles graphically for spikes or other anomalies and to produce a SVP file compatible with CARIS HIPS.

Refer to Appendix III for SVP Calibration Reports.

#### SETTLEMENT CURVE

Squat-settlement tests were performed on all vessels to obtain dynamic draft correctors. Note that in the GPSTide method of tidal corrections used on this project, dynamic draft correctors are not necessary since the computed altitudes include the dynamic draft component of sonar change in



depth. The values below were used for tides versus GPSTide comparisons only, and were not applied to any survey data.

The squat-settlement tests were performed by first establishing a 1000 meter line in the direction of the current. The survey vessel sat static at one end of the line for three minutes while logging L1/L2 GPS data. The line was then run heading north at lowest possible engine RPM then the same line run south at the same RPM, stopping at the south end of the line to obtain an additional three minutes of static L1/L2 GPS data. The line was then run again in the same pattern at incrementing vessel RPMs.

All measurements were corrected for heave, pitch, roll, and reduced to the vessel's common reference point (CRP). Static measurements observed at the end of each line set were used to compute a tide curve for tidal corrections. After post-processing with base station data in Applanix POSPac, a settlement curve of dynamic draft correctors was computed.

The squat settlement test for the R/V Locator was conducted near San Diego, CA, on May 12, 2008 (Julian Day 133).

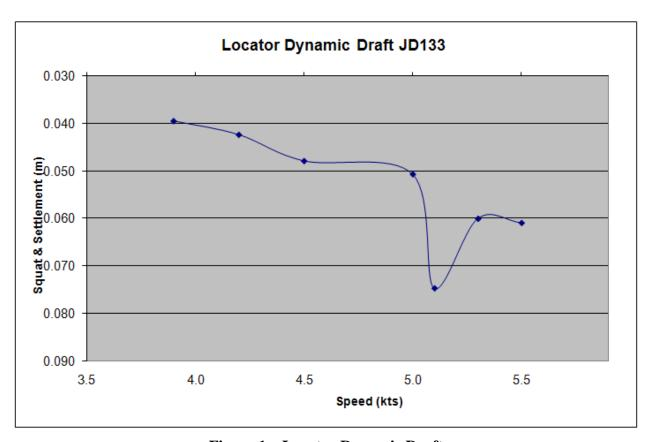


Figure 1 – Locator Dynamic Draft



**Table 2 – Locator Squat Settlement Results** 

| LOCATOR<br>DYNAMIC DRAFT CORRECTORS |      |            |  |
|-------------------------------------|------|------------|--|
| Speed (kts)                         | RPM  | Settlement |  |
| 3.9                                 | 1500 | 0.039      |  |
| 4.2                                 | 1600 | 0.042      |  |
| 4.5                                 | 1700 | 0.048      |  |
| 5.0                                 | 1800 | 0.051      |  |
| 5.1                                 | 1900 | 0.075      |  |
| 5.3                                 | 2000 | 0.060      |  |
| 5.5                                 | 2100 | 0.061      |  |

The squat settlement test for the R/V Quicksilver was conducted near Santa Barbara, CA, on August 17, 2008 (Julian Day 230).

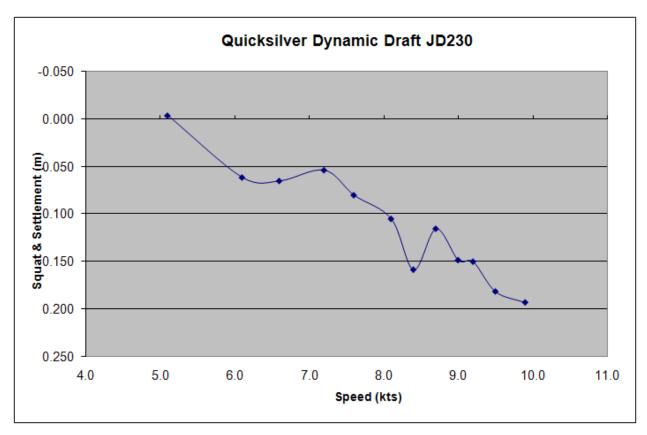


Figure 1 – Quicksilver Dynamic Draft



**Table 3 – Quicksilver Squat Settlement Results** 

| QUICKSILVER<br>DYNAMIC DRAFT CORRECTORS |      |            |  |
|---|------|------------|--|
| Speed (kts)                             | RPM  | Settlement |  |
| 5.1                                     | 750  | -0.003     |  |
| 6.1                                     | 850  | 0.062      |  |
| 6.6                                     | 950  | 0.065      |  |
| 7.2                                     | 1050 | 0.054      |  |
| 7.6                                     | 1150 | 0.080      |  |
| 8.1                                     | 1250 | 0.105      |  |
| 8.4                                     | 1350 | 0.158      |  |
| 8.7                                     | 1450 | 0.115      |  |
| 9.0                                     | 1550 | 0.148      |  |
| 9.2                                     | 1650 | 0.150      |  |
| 9.5                                     | 1750 | 0.181      |  |
| 9.9                                     | 1850 | 0.193      |  |

The squat settlement test for the R/V R2 was conducted near Eureka, CA, on November 1, 2008 (Julian Day 306).

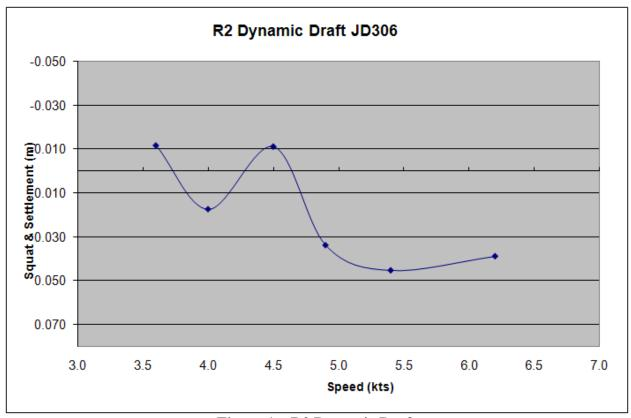


Figure 1 – R2 Dynamic Draft



**Table 4 – R2 Squat Settlement Results** 

| R2<br>DYNAMIC DRAFT CORRECTORS |      |            |  |
|--------------------------------|------|------------|--|
| Speed (kts)                    | RPM  | Settlement |  |
| 3.6                            | 400  | -0.012     |  |
| 4.0                            | 525  | 0.017      |  |
| 4.5                            | 750  | -0.011     |  |
| 4.9                            | 1000 | 0.034      |  |
| 5.4                            | 1200 | 0.045      |  |
| 6.2                            | 1300 | 0.039      |  |

The squat settlement test for the R/V D2 was conducted near Eureka, CA, on November 1, 2008 (Julian Day 306).

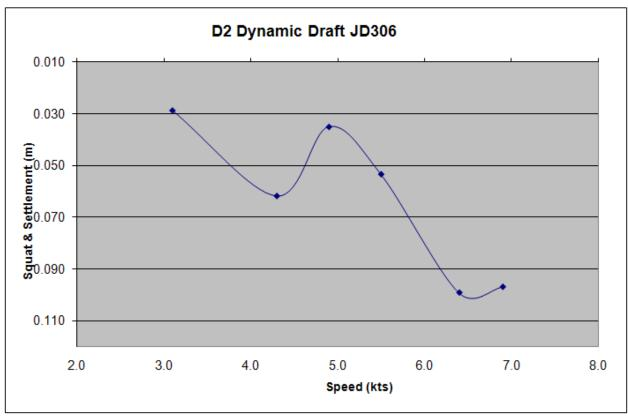


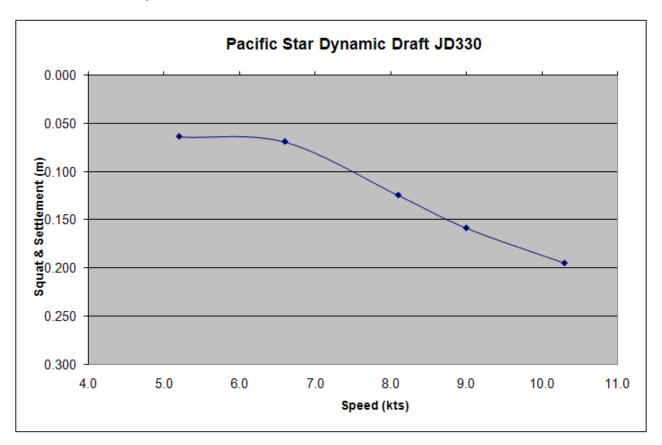
Figure 1 – D2 Dynamic Draft



**Table 5 – D2 Squat Settlement Results** 

| D2<br>DYNAMIC DRAFT CORRECTORS |      |            |  |
|--------------------------------|------|------------|--|
| Speed (kts)                    | RPM  | Settlement |  |
| 3.1                            | 600  | 0.029      |  |
| 4.3                            | 800  | 0.062      |  |
| 4.9                            | 1000 | 0.035      |  |
| 5.5                            | 1200 | 0.053      |  |
| 6.4                            | 1400 | 0.099      |  |
| 6.9                            | 1600 | 0.097      |  |

The squat settlement test for the F/V Pacific Star was conducted near Eureka, CA, on November 25, 2008 (Julian Day 330).





**Table 6 – Pacific Star Squat Settlement Results** 

| Pacific Star<br>DYNAMIC DRAFT CORRECTORS |     |            |  |  |
|--|-----|------------|--|--|
| Speed (kts)                              | RPM | Settlement |  |  |
| 5.2                                      | 350 | 0.064      |  |  |
| 6.6                                      | 450 | 0.069      |  |  |
| 8.1                                      | 550 | 0.124      |  |  |
| 9.0                                      | 600 | 0.158      |  |  |
| 9.7                                      | 650 | 0.176      |  |  |
| 10.3                                     | 700 | 0.195      |  |  |

#### STATIC DRAFT

Static draft was measured from tabs on both sides of the vessel, the average was taken, and then the correction to the common reference point was applied. The tables below show the static draft values measured for all vessels. Note that the GPSTide method of tidal corrections used on this project negates static draft measurements as final correctors (see Tide section); however, their use was still necessary in the HVF to specify sonar depth so CARIS could apply the proper sound velocity profile.

Table 7 - Draft Measurements for the R/V Locator

| DRAFT # | JULIAN DAY | DATE (UTC) | TIME (UTC) | RP to Waterline (+ down) |
|---------|------------|------------|------------|--------------------------|
| 1       | 125        | 5/4/2008   | 16:34      | 2.05                     |
| 2       | 126        | 5/5/2008   | 15:16      | 2.06                     |
| 3       | 127        | 5/6/2008   | 16:35      | 2.06                     |
| 4       | 128        | 5/7/2008   | 15:24      | 2.05                     |
| 5       | 129        | 5/8/2008   | 14:40      | 2.05                     |
| 6       | 130        | 5/9/2008   | 15:34      | 2.06                     |
| 7       | 131        | 5/10/2008  | 15:53      | 2.06                     |
| 8       | 132        | 5/11/2008  | 14:25      | 2.06                     |
| 9       | 133        | 5/12/2008  | 21:29      | 2.05                     |
| 10      | 133        | 5/12/2008  | 14:39      | 2.06                     |
| 11      | 134        | 5/13/2008  | 14:07      | 2.06                     |
| 12      | 137        | 5/16/2008  | 15:32      | 0.08                     |
| 13      | 138        | 5/17/2008  | 7:24       | 0.00                     |
| 14      | 138        | 5/17/2008  | 13:59      | 1.60                     |
| 15      | 139        | 5/18/2008  | 14:02      | 0.10                     |
| 16      | 140        | 5/19/2008  | 13:57      | 0.10                     |
| 17      | 141        | 5/20/2008  | 14:03      | 1.61                     |



| DRAFT# | JULIAN DAY | DATE (UTC) | TIME (UTC) | RP to Waterline (+ down) |
|--------|------------|------------|------------|--------------------------|
| 18     | 142        | 5/21/2008  | 13:54      | 1.60                     |
| 19     | 145        | 5/24/2008  | 13:47      | 1.60                     |
| 20     | 146        | 5/25/2008  | 13:45      | 1.60                     |
| 21     | 147        | 5/26/2008  | 13:45      | 1.60                     |
| 22     | 149        | 5/28/2008  | 13:46      | 1.60                     |
| 23     | 150        | 5/29/2008  | 13:48      | 1.60                     |
| 24     | 152        | 5/31/2008  | 14:38      | 1.60                     |
| 25     | 153        | 6/1/2008   | 14:35      | 1.60                     |
| 26     | 154        | 6/2/2008   | 15:40      | 1.60                     |
| 27     | 155        | 6/3/2008   | 16:50      | 1.59                     |
| 28     | 157        | 6/5/2008   | 22:32      | 1.60                     |
| 29     | 158        | 6/6/2008   | 13:49      | 1.60                     |
| 30     | 159        | 6/7/2008   | 14:30      | 1.59                     |
| 31     | 160        | 6/8/2008   | 13:41      | 1.59                     |
| 32     | 161        | 6/9/2008   | 13:38      | 1.60                     |
| 33     | 162        | 6/10/2008  | 13:30      | 0.08                     |
| 34     | 196        | 7/14/2008  | 13:51      | 1.55                     |

Table 8 - Draft Measurements for the R/V Quicksilver

| DRAFT # | JULIAN DAY | DATE (UTC) | TIME (UTC) | RP to Waterline (+ down) |
|---------|------------|------------|------------|--------------------------|
| 1       | 143        | 5/22/2008  | 17:19      | -0.42                    |
| 2       | 144        | 5/23/2008  | 15:37      | -0.43                    |
| 3       | 145        | 5/24/2008  | 16:45      | -0.42                    |
| 4       | 146        | 5/25/2008  | 15:00      | -0.42                    |
| 5       | 147        | 5/26/2008  | 19:17      | -0.42                    |
| 6       | 148        | 5/27/2008  | 20:40      | -0.42                    |
| 7       | 149        | 5/28/2008  | 19:41      | -0.44                    |
| 8       | 150        | 5/29/2008  | 15:55      | -0.44                    |
| 9       | 151        | 5/30/2008  | 16:45      | -0.44                    |
| 10      | 152        | 5/31/2008  | 14:15      | -0.46                    |
| 11      | 153        | 6/1/2008   | 14:13      | -0.44                    |
| 12      | 154        | 6/2/2008   | 15:43      | -0.48                    |
| 13      | 155        | 6/3/2008   | 13:39      | -0.46                    |
| 14      | 156        | 6/4/2008   | 14:50      | -0.43                    |
| 15      | 159        | 6/7/2008   | 15:18      | -0.43                    |
| 16      | 160        | 6/8/2008   | 16:01      | -0.43                    |



| DRAFT # | JULIAN DAY | DATE (UTC) | TIME (UTC) | RP to Waterline (+ down) |
|---------|------------|------------|------------|--------------------------|
| 17      | 161        | 6/9/2008   | 14:40      | -0.42                    |
| 18      | 162        | 6/10/2008  | 14:34      | -0.42                    |
| 19      | 163        | 6/11/2008  | 14:34      | -0.42                    |
| 20      | 164        | 6/12/2008  | 14:43      | -0.41                    |
| 21      | 165        | 6/13/2008  | 23:15      | -0.39                    |
| 22      | 166        | 6/14/2008  | 14:45      | -0.44                    |
| 23      | 167        | 6/15/2008  | 14:00      | -0.45                    |
| 24      | 168        | 6/16/2008  | 13:58      | -0.44                    |
| 25      | 169        | 6/17/2008  | 13:55      | -0.42                    |
| 26      | 170        | 6/18/2008  | 15:33      | -0.41                    |
| 27      | 170        | 6/18/2008  | 16:13      | -0.44                    |
| 28      | 171        | 6/19/2008  | 14:25      | -0.44                    |
| 29      | 171        | 6/19/2008  | 20:21      | -0.46                    |
| 30      | 172        | 6/20/2008  | 07:49      | -0.44                    |
| 31      | 173        | 6/21/2008  | 08:23      | -0.42                    |
| 32      | 174        | 6/22/2008  | 07:00      | -0.40                    |
| 33      | 174        | 6/22/2008  | 07:40      | -0.40                    |
| 34      | 174        | 6/22/2008  | 20:32      | -0.44                    |
| 35      | 175        | 6/23/2008  | 20:06      | -0.43                    |
| 36      | 176        | 6/24/2008  | 07:20      | -0.40                    |
| 37      | 176        | 6/24/2008  | 20:46      | -0.42                    |
| 38      | 177        | 6/25/2008  | 08:22      | -0.43                    |
| 39      | 178        | 6/26/2008  | 11:04      | -0.41                    |
| 40      | 178        | 6/26/2008  | 20:01      | -0.40                    |
| 41      | 179        | 6/27/2008  | 14:00      | -0.43                    |
| 42      | 180        | 6/28/2008  | 13:20      | -0.44                    |
| 43      | 181        | 6/29/2008  | 15:25      | -0.44                    |
| 44      | 182        | 6/30/2008  | 13:18      | -0.43                    |
| 45      | 183        | 7/1/2008   | 13:10      | -0.43                    |
| 46      | 184        | 7/2/2008   | 13:19      | -0.42                    |
| 47      | 185        | 7/3/2008   | 13:12      | -0.42                    |
| 48      | 186        | 7/4/2008   | 13:20      | -0.41                    |
| 49      | 187        | 7/5/2008   | 14:30      | -0.45                    |
| 50      | 188        | 7/6/2008   | 13:15      | -0.44                    |
| 51      | 189        | 7/7/2008   | 13:22      | -0.44                    |
| 52      | 190        | 7/8/2008   | 13:10      | -0.43                    |
| 53      | 191        | 7/9/2008   | 13:15      | -0.44                    |
| 54      | 192        | 7/10/2008  | 13:41      | -0.42                    |
| 55      | 194        | 7/12/2008  | 00:49      | -0.45                    |



| DRAFT # | JULIAN DAY | DATE (UTC) | TIME (UTC) | RP to Waterline (+ down) |
|---------|------------|------------|------------|--------------------------|
| 56      | 194        | 7/12/2008  | 14:00      | -0.45                    |
| 57      | 195        | 7/13/2008  | 14:11      | -0.42                    |
| 58      | 196        | 7/14/2008  | 14:14      | -0.42                    |
| 59      | 196        | 7/14/2008  | 22:05      | -0.42                    |
| 60      | 197        | 7/15/2008  | 16:37      | -0.41                    |
| 61      | 198        | 7/16/2008  | 07:25      | -0.37                    |
| 62      | 198        | 7/16/2008  | 20:55      | -0.45                    |
| 63      | 199        | 7/17/2008  | 19:25      | -0.43                    |
| 64      | 200        | 7/18/2008  | 07:18      | -0.43                    |
| 65      | 201        | 7/19/2008  | 18:57      | -0.38                    |
| 66      | 202        | 7/20/2008  | 07:45      | -0.42                    |
| 67      | 203        | 7/21/2008  | 06:59      | -0.41                    |
| 68      | 203        | 7/21/2008  | 07:22      | -0.40                    |
| 69      | 204        | 7/22/2008  | 07:01      | -0.39                    |
| 70      | 204        | 7/22/2008  | 07:46      | -0.39                    |
| 71      | 204        | 7/22/2008  | 19:30      | -0.39                    |
| 72      | 204        | 7/22/2008  | 20:06      | -0.44                    |
| 73      | 205        | 7/23/2008  | 19:00      | -0.43                    |
| 74      | 206        | 7/24/2008  | 04:57      | -0.42                    |
| 75      | 206        | 7/24/2008  | 07:48      | -0.43                    |
| 76      | 206        | 7/24/2008  | 20:15      | -0.44                    |
| 77      | 208        | 7/26/2008  | 07:20      | -0.40                    |
| 78      | 208        | 7/26/2008  | 20:00      | -0.44                    |
| 79      | 209        | 7/27/2008  | 07:22      | -0.42                    |
| 80      | 209        | 7/27/2008  | 20:00      | -0.44                    |
| 81      | 210        | 7/28/2008  | 09:07      | -0.43                    |
| 82      | 211        | 7/29/2008  | 07:45      | -0.42                    |
| 83      | 211        | 7/29/2008  | 20:42      | -0.46                    |
| 84      | 212        | 7/30/2008  | 12:42      | -0.44                    |
| 85      | 213        | 7/31/2008  | 06:51      | -0.43                    |
| 86      | 213        | 7/31/2008  | 07:33      | -0.43                    |
| 87      | 213        | 7/31/2008  | 19:46      | -0.43                    |
| 88      | 214        | 8/1/2008   | 07:20      | -0.40                    |
| 89      | 215        | 8/2/2008   | 07:00      | -0.46                    |
| 90      | 215        | 8/2/2008   | 19:20      | -0.45                    |
| 91      | 216        | 8/3/2008   | 07:20      | -0.43                    |
| 92      | 216        | 8/3/2008   | 19:41      | -0.43                    |
| 93      | 217        | 8/4/2008   | 07:20      | -0.40                    |
| 94      | 217        | 8/4/2008   | 20:22      | -0.46                    |



| DRAFT# | JULIAN DAY | DATE (UTC) | TIME (UTC) | RP to Waterline (+ down) |
|--------|------------|------------|------------|--------------------------|
| 95     | 218        | 8/5/2008   | 07:17      | -0.44                    |
| 96     | 218        | 8/5/2008   | 17:45      | -0.43                    |
| 97     | 219        | 8/6/2008   | 07:15      | -0.40                    |
| 98     | 220        | 8/7/2008   | 07:30      | -0.45                    |
| 99     | 221        | 8/8/2008   | 14:27      | -0.43                    |
| 100    | 222        | 8/9/2008   | 07:30      | -0.42                    |
| 101    | 222        | 8/9/2008   | 20:30      | -0.42                    |
| 102    | 223        | 8/10/2008  | 07:20      | -0.40                    |
| 103    | 223        | 8/10/2008  | 20:50      | -0.45                    |
| 104    | 224        | 8/11/2008  | 07:26      | -0.44                    |
| 105    | 224        | 8/11/2008  | 19:30      | -0.43                    |
| 106    | 225        | 8/12/2008  | 17:40      | -0.43                    |
| 107    | 225        | 8/12/2008  | 20:00      | -0.43                    |
| 108    | 226        | 8/13/2008  | 07:44      | -0.41                    |
| 109    | 226        | 8/13/2008  | 19:50      | -0.45                    |
| 110    | 227        | 8/14/2008  | 07:39      | -0.42                    |
| 111    | 227        | 8/14/2008  | 20:54      | -0.43                    |
| 112    | 229        | 8/16/2008  | 07:31      | -0.40                    |
| 113    | 230        | 8/17/2008  | 08:12      | -0.41                    |
| 114    | 230        | 8/17/2008  | 21:50      | -0.45                    |
| 115    | 231        | 8/18/2008  | 11:51      | -0.38                    |
| 116    | 231        | 8/18/2008  | 20:00      | -0.40                    |

Table 9 - Draft Measurements for the F/V Pacific Star

| DRAFT# | JULIAN DAY | DATE (UTC) | TIME (UTC) | RP to Waterline (+ down) |
|--------|------------|------------|------------|--------------------------|
| 1      | 233        | 8/20/2008  | 19:00      | -1.97                    |
| 2      | 235        | 8/22/2008  | 01:30      | -1.93                    |
| 3      | 236        | 8/23/2008  | 02:01      | -1.89                    |
| 4      | 237        | 8/24/2008  | 16:16      | -1.90                    |
| 5      | 238        | 8/25/2008  | 04:09      | -1.92                    |
| 6      | 238        | 8/25/2008  | 14:57      | -1.91                    |
| 7      | 239        | 8/26/2008  | 02:17      | -1.97                    |
| 8      | 239        | 8/26/2008  | 14:03      | -1.97                    |
| 9      | 240        | 8/27/2008  | 13:35      | -1.96                    |
| 10     | 240        | 8/27/2008  | 16:13      | -1.97                    |
| 11     | 240        | 8/27/2008  | 17:20      | -1.96                    |
| 12     | 241        | 8/28/2008  | 02:07      | -1.93                    |
| 13     | 241        | 8/28/2008  | 14:16      | -1.93                    |



| DRAFT# | JULIAN DAY | DATE (UTC) | TIME (UTC) | RP to Waterline (+ down) |
|--------|------------|------------|------------|--------------------------|
| 14     | 242        | 8/29/2008  | 14:32      | -1.79                    |
| 15     | 243        | 8/30/2008  | 02:21      | -1.85                    |
| 16     | 243        | 8/30/2008  | 14:31      | -1.83                    |
| 17     | 244        | 8/31/2008  | 02:18      | -1.83                    |
| 18     | 244        | 8/31/2008  | 15:11      | -1.85                    |
| 19     | 245        | 9/1/2008   | 01:48      | -1.82                    |
| 20     | 245        | 9/1/2008   | 15:12      | -1.87                    |
| 21     | 246        | 9/2/2008   | 01:58      | -1.83                    |
| 22     | 247        | 9/3/2008   | 14:36      | -1.83                    |
| 23     | 248        | 9/4/2008   | 00:55      | -1.81                    |
| 24     | 248        | 9/4/2008   | 14:14      | -1.87                    |
| 25     | 249        | 9/5/2008   | 01:37      | -1.85                    |

Table 10 - Draft Measurements for the R/V R2

| DRAFT# | JULIAN DAY | DATE (UTC) | TIME (UTC) | RP to Waterline (+ down) |
|--------|------------|------------|------------|--------------------------|
| 1      | 237        | 8/24/2008  | 00:58      | -0.24                    |
| 2      | 240        | 8/27/2008  | 15:17      | -0.22                    |
| 3      | 241        | 8/28/2008  | 14:24      | -0.22                    |
| 4      | 243        | 8/30/2008  | 14:23      | -0.24                    |
| 5      | 244        | 8/31/2008  | 15:36      | -0.24                    |
| 6      | 245        | 9/1/2008   | 17:36      | -0.23                    |
| 7      | 246        | 9/2/2008   | 14:38      | -0.27                    |
| 8      | 247        | 9/3/2008   | 14:47      | -0.24                    |

Table 11 - Draft Measurements for the R/V D2

| DRAFT# | JULIAN DAY | DATE (UTC) | TIME (UTC) | RP to Waterline (+ down) |
|--------|------------|------------|------------|--------------------------|
| 1      | 233        | 8/20/2008  | 16:08      | -0.20                    |
| 2      | 235        | 8/22/2008  | 15:05      | -0.20                    |
| 3      | 239        | 8/26/2008  | 14:05      | -0.20                    |
| 4      | 240        | 8/27/2008  | 14:30      | -0.20                    |
| 5      | 241        | 8/28/2008  | 14:10      | -0.21                    |
| 6      | 242        | 8/29/2008  | 14:29      | -0.20                    |
| 7      | 244        | 8/31/2008  | 15:07      | -0.20                    |
| 8      | 245        | 9/1/2008   | 14:57      | -0.20                    |
| 9      | 247        | 9/3/2008   | 14:29      | -0.20                    |
| 10     | 248        | 9/4/2008   | 14:15      | -0.19                    |



#### **TIDES**

All sounding data were initially reduced to MLLW using predicted tidal data. Predicted tides were used for preliminary processing only.

Final tidal corrections for this project were GPS-derived. POS files logged continuously during data acquisition on each vessel were post-processed using Applanix POSPac software with concurrent onshore dual-frequency base station data and/or precise timing and ephemeris files to create a smoothed best estimate of trajectory (SBET) file. The SBET was then loaded in to each line in CARIS HIPS, replacing the real time GPS altitude with a post-processed GPS altitude. See the Horizontal and Vertical Control Report more for details concerning SBET generation.

The CARIS GPSTide function was then run on each line, computing tidal corrections by utilizing the GPS altitude, corrected for waterline offsets as well as vessel heave. It reduced the altitude to MLLW by use of NAD83 to MLLW offset grids produced by NOAA's VDatum software.

The CARIS GPSTide function works as follows:

GPSTide = GPS Height – Datum Height – Heave – Waterline Offset,

Where "GPS Height" is the altitude of the vessel reference point (RP) above NAD83 that has been loaded into each line from the SBET, "Datum Height" is the offset between NAD83 and MLLW as calculated by VDatum, "Heave" is the TrueHeave that has been loaded in to each line, and "Waterline Offset" is the applicable offset between the RP and the waterline from the vessel configuration file.

Although heave and waterline offset measurements are not necessary to compute GPS Tide since altitudes of the sonar relative to a "fixed" surface (the NAD83 ellipsoid) are being calculated, they do need to be removed from the computed GPSTide as shown above since CARIS HIPS applied those corrections during sound velocity correction. Note that GPS Tide corrects for changes in sonar depth as a result of dynamic draft as well.

After GPS Tide was computed, all lines were then re-merged, selecting the merge option "Apply GPS Tide".

Tide station data were used only for comparison with the GPSTides. See each survey's Descriptive Report for specific results of the tide – GPSTide comparisons.

For more detail concerning the GPSTide method of tidal reduction see the Horizontal and Vertical Control Report.



#### VESSEL ATTITUDE: HEADING, HEAVE, PITCH, AND ROLL

Vessel heading and dynamic motion were measured by the Applanix POSMV 320 V4 on all vessels. The system calculated heading by inversing between two Trimble GPS generated antenna positions. An accelerometer block (the IMU), which measured vessel attitude, was mounted directly above the multibeam transducer. The operational accuracy specifications for this system, as documented by the manufacturer, are as follows:

**Table 12 - POS MV Specifications** 

| POS MV Accuracy |                            |  |  |  |
|-----------------|----------------------------|--|--|--|
| Pitch and Roll  | 0.02°                      |  |  |  |
| Heading         | 0.02°                      |  |  |  |
| Heave           | 5% or 5-cm over 20 seconds |  |  |  |

#### **CALIBRATIONS**

#### Multibeam

For all vessels and sonar configurations, patch tests were conducted to identify alignment errors (timing, pitch, heading and roll) between the motion sensor and the multibeam transducer(s). Patch test calibration values used to correct all soundings for the survey are shown in Table 4.

**Table 13 - Patch Test Results Summary** 

| Vessel       | PatchTest          | Sonar                             | Timing | Pitch  | Roll      | Azimuth |
|--------------|--------------------|-----------------------------------|--------|--------|-----------|---------|
|              | Day <sup>1</sup>   |                                   | Error  | Offset | Offset    | Offset  |
| Pacific Star | JD234              | 7125 400 kHz (256 mode)           | 0.000  | -1.300 | -0.490    | -0.640  |
|              |                    | 7125 200 kHz (256 mode)           | 0.000  | -1.310 | -0.430    | -0.970  |
|              | JD235              | 8111                              | 0.000  | -0.700 | -0.080    | 0.600   |
| R2           | JD245              | 7125 400 kHz (256 mode)           | 0.000  | 2.150  | 0.500     | -1.090  |
|              |                    | 7125 200 kHz (256 mode)           | 0.000  | 2.050  | 0.580     | -0.800  |
| D2           | JD236              | 7125 400 kHz (256 mode)           | 0.000  | 1.990  | 1.090     | 1.850   |
|              | JD244 <sup>2</sup> |                                   | 0.000  | 2.290  | 1.430     | 0.840   |
| Locator      | JD085              | 7125 400 kHz Port (256 dual mode) | 0.000  | 1.300  | $0.350^3$ | -0.800  |
|              |                    | 7125 400 kHz Stbd (256 dual mode) | 0.000  | 0.500  | $0.150^4$ | 1.100   |
|              |                    | 7125 200 kHz (256 mode)           | 0.000  | -0.300 | 0.370     | -0.300  |

<sup>&</sup>lt;sup>1</sup> Julian day the actual test was done is listed. May be pre-dated in CARIS HVF to cover lines ran before patchtest.

<sup>4</sup> -14.300 roll for rotation to stbd

<sup>&</sup>lt;sup>2</sup> D2 7125 sonar head was removed for troubleshooting, necessitating this repatch.

<sup>&</sup>lt;sup>3</sup> +14.600 roll for rotation to port



|             |       | 7125 200 kHz Port (256EA dual mode)   | -0.002 | 1.100  | $0.550^{5}$  | 0.200  |
|-------------|-------|---------------------------------------|--------|--------|--------------|--------|
|             |       | 7125 200 kHz Stbd (256EA dual mode)   | -0.002 | 0.400  | $0.250^6$    | 0.700  |
|             |       | 7125 200 kHz Port (256ED dual mode)   | -0.002 | 1.100  | $0.550^{7}$  | 0.200  |
|             |       | 7125 200 kHz Stbd (256ED dual mode)   | -0.002 | 0.400  | $0.250^{8}$  | 0.500  |
|             | JD158 | 7125 400 kHz (512 mode)               | 0.000  | -1.200 | 0.200        | -0.300 |
|             | JD136 | 8125                                  | -0.003 | 0.000  | 0.100        | -1.200 |
|             | JD137 |                                       | -0.003 | 0.000  | 0.110        | -1.200 |
|             | JD196 | 8111                                  | 0.000  | 0.000  | 1.420        | -0.500 |
| Quicksilver | JD142 | 7125 400 kHz Port (512 dual mode)     | -0.003 | -2.900 | $0.270^{9}$  | -1.700 |
|             |       | 7125 400 kHz Stbd (512 dual mode)     | -0.003 | -4.900 | $0.080^{10}$ | -0.500 |
|             |       | 7125 200 kHz Port (256 dual mode)     | -0.003 | -3.000 | $0.500^{11}$ | -1.500 |
|             |       | 7125 200 kHz Stbd (256 dual mode)     | -0.003 | -2.900 | $0.240^{12}$ | -0.600 |
|             | JD143 | 7125 200 kHz Stbd (256 single tilted) | 0.000  | -3.950 | $0.250^{13}$ | -1.100 |
|             | JD148 |                                       | 0.000  | -3.850 | $0.100^{14}$ | -0.200 |
|             | JD157 | 7125 200 kHz (256 mode)               | 0.000  | -0.800 | 1.250        | 1.900  |
|             | JD166 |                                       | 0.000  | -0.900 | 1.290        | 0.000  |
|             | JD157 | 7125 400 kHz (256 mode)               | 0.000  | -0.700 | 1.100        | 0.900  |
|             | JD166 |                                       | 0.000  | -1.500 | 1.200        | 0.900  |
|             | JD157 | 7125 400 kHz (512 mode)               | 0.000  | -0.700 | 1.100        | 0.900  |
|             | JD166 |                                       | 0.000  | -1.500 | 1.200        | 0.900  |

Frequent patch tests were done for the 7125 systems when they were operating in dual head mode (approximately 15° tilt to port and stbd) as various tests were done to optimize the system. In the end it was decided the dual head setup was not advantageous for this project mostly because of the limitation of along track resolution. Limited data was collected with the dual head system, consisting of data in H11875 and a small part of H11876, but resulted in the many vessel configurations listed above. Despite the decision to discontinue the use of a dual-head system, all data collected with it meets specifications.

#### Additional Sounding Techniques

None used.

<sup>&</sup>lt;sup>5</sup> +14.600 roll for rotation to port

<sup>&</sup>lt;sup>6</sup> -14.300 roll for rotation to stbd

<sup>&</sup>lt;sup>7</sup> 14.600 roll for rotation to port

<sup>&</sup>lt;sup>8</sup> -14.300 roll for rotation to stbd

<sup>&</sup>lt;sup>9</sup> +14.590 roll for rotation to port

<sup>10 -13.950</sup> roll for rotation to stbd

<sup>&</sup>lt;sup>11</sup> +14.590 roll for rotation to port

<sup>&</sup>lt;sup>12</sup> -13.950 roll for rotation to stbd <sup>13</sup> -13.950 roll for rotation to stbd

<sup>&</sup>lt;sup>14</sup> -13.950 roll for rotation to stbd



#### **D** - Approval Sheet

### **Approval Sheet**

For

# H11875, H11876, H11877, H11878, H11879, H11880, H11881, H11882, H11883, H11891, H11950, H11951, H11952, H11953

Standard field surveying and processing procedures were followed in producing this survey in accordance with the following documents:


M-L906-KR-08 Statement of Work NOS Hydrographic Surveys Specifications and Deliverables, April 2008 Edition Fugro Pelagos, Inc. Acquisition Procedures (2008- NOAAAcquisitionProcedures); Fugro Pelagos, Inc. Processing Procedures (2008-NOAAProcessingProcedures);

The data were reviewed daily during acquisition and processing, and the survey is complete and adequate for its intended purpose.

This report has been reviewed and approved. All records are forwarded for final review and processing to the Chief, Pacific Hydrographic Branch.

Approved and forwarded,

Dean Moyles, Lead Hydrographer Fugro Pelagos, Inc. Survey Party





## Appendix I – Equipment List and Software Versions

## Equipment

**Table 14 - Equipment List** 

| Description                               | Ast_SerialNumber |
|---|------------------|
| AML SV PLUS VELOCITY PROBE (MVP)          | 7522             |
| AML SV PLUS VELOCITY PROBE (MVP)          | 7523             |
| AML SV PLUS VELOCITY PROBE 1000DBAR       | 4431             |
| AML SV PLUS VELOCITY PROBE 1000DBAR       | 4656             |
| AML SV PLUS VELOCITY PROBE 1000DBAR       | 4703             |
| AML SV PLUS VELOCITY PROBE 1000DBAR       | 4820             |
| AML SV PLUS VELOCITY PROBE 1000DBAR       | 4966             |
| AML SV PLUS VELOCITY PROBE 1000DBAR       | 5282             |
| AML SV PLUS VELOCITY PROBE 1000DBAR       | 5283             |
| AML SV PLUS VELOCITY PROBE 1000DBAR       | 5284             |
| AML SV PLUS VELOCITY PROBE 1000DBAR       | 5353             |
| AML SV PLUS VELOCITY PROBE 1000DBAR       | 5354             |
| APPLANIX IMU 200                          | 231              |
| APPLANIX IMU 200                          | 241              |
| APPLANIX IMU 200                          | 49               |
| APPLANIX IMU 200                          | 730              |
| APPLANIX IMU 200                          | 778              |
| APPLANIX POS MV PROCESSOR L1/L2(RTK)      | 2148             |
| APPLANIX POS MV PROCESSOR L1/L2(RTK)      | 2151             |
| APPLANIX POS MV PROCESSOR L1/L2(RTK)      | 2161             |
| APPLANIX POS MV PROCESSOR L1/L2(RTK)      | 2355             |
| APPLANIX POS MV PROCESSOR L1/L2(RTK)      | 2640             |
| BROOKE OCEAN MVP-30 CONTROL I/O DECK UNIT | 10597            |
| BROOKE OCEAN MVP-30 SSFF (FISH)           | 10598            |
| BROOKE OCEAN MVP-30 SSFF (FISH)           | 10599            |
| BROOKE OCEAN MVP-30 TOW BLOCK             | 10596            |
| BROOKE OCEAN MVP-30 WINCH                 | 10595            |
| COMPUTER DELL PC (PROCESSING)             | 1454KC1          |
| COMPUTER DELL PC (PROCESSING)             | 21DFQB1          |
| COMPUTER DELL PC (PROCESSING)             | 2454KC1          |



| COMPUTER DELL PC (PROCESSING)         4454KC1           COMPUTER DELL PC (PROCESSING)         6F55ZC1           COMPUTER DELL PC (PROCESSING)         8354KC1           COMPUTER DELL PC (PROCESSING)         C86VP81           COMPUTER DELL PC (PROCESSING)         F354KC1           COMPUTER DELL PC (PROCESSING)         G354KC1           COMPUTER DELL PC (PROCESSING)         H354KC1           COMPUTER DELL PC (PROCESSING)         H554KC1           COMPUTER DELL PC (PROCESSING)         H552KC1           COMPUTER RACKMOUNT (MVP)         874E50040A10050           COMPUTER RACKMOUNT PC (FPI-ACQUISITION)         BGR602498           COMPUTER RACKMOUNT PC (FPI-ACQUISITION)         BGR602562           COMPUTER RACKMOUNT PC (FPI-ACQUISITION)         BGR602564           COMPUTER RACKMOUNT PC (FPI-ACQUISITION)         BGR602603           COMPUTER RACKMOUNT PC (FPI-ACQUISITION)         BGR602606           COMPUTER RACKMOUNT PC (FPI-ACQUISITION)         BGR602607           COMPUTER RACKMOUNT PC (FPI-ACQUISITION)         BGR602608           DONGLE ARCGIS ARCVIEW (ESRI)         37114247-VIEW3           DONGLE ARCGIS ARCVIEW (ESRI)         37114247-VIEW3           DONGLE ARCGIS ARCVIEW (ESRI)         37114247-VIEW4           DONGLE CARIS - NT (HIPS/SIPS)         CW9604665           DONGL   | COMPUTER DELL PC (PROCESSING)           | 2FS5ZC1         |
|--|---|-----------------|
| COMPUTER DELL PC (PROCESSING) COMPUTER DELL PC (PROCESSING) COMPUTER DELL PC (PROCESSING) COMPUTER DELL PC (PROCESSING) F354KC1 COMPUTER DELL PC (PROCESSING) G354KC1 COMPUTER DELL PC (PROCESSING) H354KC1 COMPUTER DELL PC (PROCESSING) H354KC1 COMPUTER DELL PC (PROCESSING) H354KC1 COMPUTER ROLL PC (PROCESSING) H355KC1 COMPUTER RACKMOUNT (MVP) R74E50040A10050 COMPUTER RACKMOUNT PC (FPI-ACQUISITION) BGR602498 COMPUTER RACKMOUNT PC (FPI-ACQUISITION) BGR602562 COMPUTER RACKMOUNT PC (FPI-ACQUISITION) BGR602564 COMPUTER RACKMOUNT PC (FPI-ACQUISITION) BGR602603 COMPUTER RACKMOUNT PC (FPI-ACQUISITION) BGR602604 COMPUTER RACKMOUNT PC (FPI-ACQUISITION) BGR602606 COMPUTER RACKMOUNT PC (FPI-ACQUISITION) BGR602606 COMPUTER RACKMOUNT PC (FPI-ACQUISITION) BGR602607 COMPUTER RACKMOUNT PC (FPI-ACQUISITION) BGR602608 DONGLE ARCGIS ARCVIEW (ESRI) 37114247-VIEW3 DONGLE ARCGIS ARCVIEW (ESRI) 37114247-VIEW4 DONGLE ARCGIS ARCVIEW (ESRI) 37150457 DONGLE ARCGIS ARCVIEW (ESRI) 37150457 DONGLE ARCGIS ARCVIEW (ESRI) 37152209-VIEW1 DONGLE CARIS - NT (HIPS/SIPS) CW9604665 DONGLE CARIS - NT (HIPS/SIPS) CW9604705 DONGLE CARIS - NT (HIPS/SIPS) CW9604871 DONGLE CARIS - NT (HIPS/SIPS) CW9604873 DONGLE CARIS - NT (HIPS/SIPS) CW9605663 DONGLE CARIS - NT (HIPS/SIPS) CW9605663 DONGLE CARIS - NT (HIPS/SIPS) CW9605666 DONGLE CARIS - NT (HIPS/SIPS) CW9605663 DONGLE CARIS - NT (HIPS/SIPS) CW9605666 DONGLE CARIS - NT (HIPS/SIPS) | COMPUTER DELL PC (PROCESSING)           | 4454KC1         |
| COMPUTER DELL PC (PROCESSING)  H354KC1  COMPUTER DELL PC (PROCESSING)  COMPUTER DELL PC (PROCESSING)  COMPUTER RACKMOUNT (MVP)  R74E50040A10050  COMPUTER RACKMOUNT PC (FPI-ACQUISITION)  BGR602498  COMPUTER RACKMOUNT PC (FPI-ACQUISITION)  BGR602564  COMPUTER RACKMOUNT PC (FPI-ACQUISITION)  BGR602603  COMPUTER RACKMOUNT PC (FPI-ACQUISITION)  BGR602604  COMPUTER RACKMOUNT PC (FPI-ACQUISITION)  BGR602606  COMPUTER RACKMOUNT PC (FPI-ACQUISITION)  BGR602606  COMPUTER RACKMOUNT PC (FPI-ACQUISITION)  BGR602607  COMPUTER RACKMOUNT PC (FPI-ACQUISITION)  BGR602607  COMPUTER RACKMOUNT PC (FPI-ACQUISITION)  BGR602608  DONGLE ARCGIS ARCVIEW (ESRI)  37114247-VIEW3  DONGLE ARCGIS ARCVIEW (ESRI)  37114247-VIEW4  DONGLE ARCGIS ARCVIEW (ESRI)  3715209-VIEW1  DONGLE ARCGIS ARCVIEW (ESRI)  3715209-VIEW1  DONGLE CARIS - NT (HIPS/SIPS)  CW9604665  DONGLE CARIS - NT (HIPS/SIPS)  CW9604871  DONGLE CARIS - NT (HIPS/SIPS)  CW9604872  DONGLE CARIS - NT (HIPS/SIPS)  CW9604873  DONGLE CARIS - NT (HIPS/SIPS)  CW9604894  DONG | COMPUTER DELL PC (PROCESSING)           | 6FS5ZC1         |
| COMPUTER DELL PC (PROCESSING)         G354KC1           COMPUTER DELL PC (PROCESSING)         G354KC1           COMPUTER DELL PC (PROCESSING)         H354KC1           COMPUTER DELL PC (PROCESSING)         HDS5ZC1           COMPUTER RACKMOUNT (MVP)         874E50040A10050           COMPUTER RACKMOUNT PC (FPI-ACQUISITION)         BGR602498           COMPUTER RACKMOUNT PC (FPI-ACQUISITION)         BGR602562           COMPUTER RACKMOUNT PC (FPI-ACQUISITION)         BGR602564           COMPUTER RACKMOUNT PC (FPI-ACQUISITION)         BGR602603           COMPUTER RACKMOUNT PC (FPI-ACQUISITION)         BGR602606           COMPUTER RACKMOUNT PC (FPI-ACQUISITION)         BGR602606           COMPUTER RACKMOUNT PC (FPI-ACQUISITION)         BGR602607           COMPUTER RACKMOUNT PC (FPI-ACQUISITION)         BGR602608           DONGLE ARCGIS ARCVIEW (ESRI)         37114247-VIEW3           DONGLE ARCGIS ARCVIEW (ESRI)         37114247-VIEW4           DONGLE ARCGIS ARCVIEW (ESRI)         37152209-VIEW1           DONGLE CARIS - NT (HIPS/SIPS)         CW9604665           DONGLE CARIS - NT (HIPS/SIPS)         CW9604705           DONGLE CARIS - NT (HIPS/SIPS)         CW9604871           DONGLE CARIS - NT (HIPS/SIPS)         CW9604872           DONGLE CARIS - NT (HIPS/SIPS)         CW9604873 <t< td=""><td>COMPUTER DELL PC (PROCESSING)</td><td>B354KC1</td></t<>   | COMPUTER DELL PC (PROCESSING)           | B354KC1         |
| COMPUTER DELL PC (PROCESSING)         G354KC1           COMPUTER DELL PC (PROCESSING)         H354KC1           COMPUTER DELL PC (PROCESSING)         HDS5ZC1           COMPUTER RACKMOUNT (MVP)         874E50040A10050           COMPUTER RACKMOUNT PC (FPI-ACQUISITION)         BGR602498           COMPUTER RACKMOUNT PC (FPI-ACQUISITION)         BGR602562           COMPUTER RACKMOUNT PC (FPI-ACQUISITION)         BGR602603           COMPUTER RACKMOUNT PC (FPI-ACQUISITION)         BGR602604           COMPUTER RACKMOUNT PC (FPI-ACQUISITION)         BGR602606           COMPUTER RACKMOUNT PC (FPI-ACQUISITION)         BGR602607           COMPUTER RACKMOUNT PC (FPI-ACQUISITION)         BGR602607           COMPUTER RACKMOUNT PC (FPI-ACQUISITION)         BGR602608           DONGLE ARCGIS ARCVIEW (ESRI)         37114247-VIEW3           DONGLE ARCGIS ARCVIEW (ESRI)         37114247-VIEW4           DONGLE ARCGIS ARCVIEW (ESRI)         37150457           DONGLE ARCGIS ARCVIEW (ESRI)         37150457           DONGLE CARIS - NT (HIPS/SIPS)         CW9604665           DONGLE CARIS - NT (HIPS/SIPS)         CW9604665           DONGLE CARIS - NT (HIPS/SIPS)         CW9604871           DONGLE CARIS - NT (HIPS/SIPS)         CW9604872           DONGLE CARIS - NT (HIPS/SIPS)         CW9604873   | COMPUTER DELL PC (PROCESSING)           | C86VP81         |
| COMPUTER DELL PC (PROCESSING)         H354KC1           COMPUTER DELL PC (PROCESSING)         HDS5ZC1           COMPUTER RACKMOUNT (MVP)         874E50040A10050           COMPUTER RACKMOUNT PC (FPI-ACQUISITION)         BGR602498           COMPUTER RACKMOUNT PC (FPI-ACQUISITION)         BGR602562           COMPUTER RACKMOUNT PC (FPI-ACQUISITION)         BGR602603           COMPUTER RACKMOUNT PC (FPI-ACQUISITION)         BGR602604           COMPUTER RACKMOUNT PC (FPI-ACQUISITION)         BGR602606           COMPUTER RACKMOUNT PC (FPI-ACQUISITION)         BGR602607           COMPUTER RACKMOUNT PC (FPI-ACQUISITION)         BGR602608           DONGLE ARCGIS ARCVIEW (ESRI)         37114247-VIEW3           DONGLE ARCGIS ARCVIEW (ESRI)         37114247-VIEW4           DONGLE ARCGIS ARCVIEW (ESRI)         37150457           DONGLE ARCGIS ARCVIEW (ESRI)         37150457           DONGLE CARIS - NT (HIPS/SIPS)         CW9604665           DONGLE CARIS - NT (HIPS/SIPS)         CW9604665           DONGLE CARIS - NT (HIPS/SIPS)         CW9604871           DONGLE CARIS - NT (HIPS/SIPS)         CW9604872           DONGLE CARIS - NT (HIPS/SIPS)         CW9604873           DONGLE CARIS - NT (HIPS/SIPS)         CW9604873           DONGLE CARIS - NT (HIPS/SIPS)         CW9605328 <td< td=""><td>COMPUTER DELL PC (PROCESSING)</td><td>F354KC1</td></td<>   | COMPUTER DELL PC (PROCESSING)           | F354KC1         |
| COMPUTER DELL PC (PROCESSING)         HDS5ZC1           COMPUTER RACKMOUNT (MVP)         874E50040A10050           COMPUTER RACKMOUNT PC (FPI-ACQUISITION)         BGR602498           COMPUTER RACKMOUNT PC (FPI-ACQUISITION)         BGR602562           COMPUTER RACKMOUNT PC (FPI-ACQUISITION)         BGR602564           COMPUTER RACKMOUNT PC (FPI-ACQUISITION)         BGR602603           COMPUTER RACKMOUNT PC (FPI-ACQUISITION)         BGR602604           COMPUTER RACKMOUNT PC (FPI-ACQUISITION)         BGR602606           COMPUTER RACKMOUNT PC (FPI-ACQUISITION)         BGR602607           COMPUTER RACKMOUNT PC (FPI-ACQUISITION)         BGR602608           DONGLE ARCGIS ARCVIEW (ESRI)         37114247-VIEW3           DONGLE ARCGIS ARCVIEW (ESRI)         37150457           DONGLE ARCGIS ARCVIEW (ESRI)         37150457           DONGLE ARCGIS ARCVIEW (ESRI)         3715029-VIEW1           DONGLE CARIS - NT (HIPS/SIPS)         CW9604665           DONGLE CARIS - NT (HIPS/SIPS)         CW9604705           DONGLE CARIS - NT (HIPS/SIPS)         CW9604871           DONGLE CARIS - NT (HIPS/SIPS)         CW9604873           DONGLE CARIS - NT (HIPS/SIPS)         CW9604873           DONGLE CARIS - NT (HIPS/SIPS)         CW9605663           DONGLE CARIS - NT (HIPS/SIPS)         CW9605666  | COMPUTER DELL PC (PROCESSING)           | G354KC1         |
| COMPUTER RACKMOUNT (MVP)         874E50040A10050           COMPUTER RACKMOUNT PC (FPI-ACQUISITION)         BGR602498           COMPUTER RACKMOUNT PC (FPI-ACQUISITION)         BGR602562           COMPUTER RACKMOUNT PC (FPI-ACQUISITION)         BGR602564           COMPUTER RACKMOUNT PC (FPI-ACQUISITION)         BGR602603           COMPUTER RACKMOUNT PC (FPI-ACQUISITION)         BGR602606           COMPUTER RACKMOUNT PC (FPI-ACQUISITION)         BGR602607           COMPUTER RACKMOUNT PC (FPI-ACQUISITION)         BGR602608           DONGLE ARCKMOUNT PC (FPI-ACQUISITION)         BGR602608           DONGLE ARCKMOUNT PC (FPI-ACQUISITION)         BGR602608           DONGLE ARCKMOUNT PC (FPI-ACQUISITION)         BGR602607           COMPUTER RACKMOUNT PC (FPI-ACQUISITION)         BGR602608           DONGLE ARCKMOUNT PC (FPI-ACQUISITION)         BGR602607           COMPUTER RACKMOUNT PC (FPI-ACQUISITION)         BGR602608           DONGLE ARCKS ARCKWIEW (ESRI)         37114247-VIEW3           DONGLE ARCKS ARCKWIEW (ESRI)         37152209-VIEW1           DONGLE CARIS - NT (HIPS/SIPS)         CW9604665           DONGLE C  | COMPUTER DELL PC (PROCESSING)           | H354KC1         |
| COMPUTER RACKMOUNT PC (FPI-ACQUISITION)  COMPUTER RACKMOUNT PC (FPI-ACQUISITION)  BGR602562  COMPUTER RACKMOUNT PC (FPI-ACQUISITION)  BGR602564  COMPUTER RACKMOUNT PC (FPI-ACQUISITION)  BGR602603  COMPUTER RACKMOUNT PC (FPI-ACQUISITION)  BGR602604  COMPUTER RACKMOUNT PC (FPI-ACQUISITION)  BGR602606  COMPUTER RACKMOUNT PC (FPI-ACQUISITION)  BGR602607  COMPUTER RACKMOUNT PC (FPI-ACQUISITION)  BGR602608  DONGLE RACKMOUNT PC (FPI-ACQUISITION)  BGR602608  DONGLE ARCGIS ARCVIEW (ESRI)  37114247-VIEW3  DONGLE ARCGIS ARCVIEW (ESRI)  371150457  DONGLE ARCGIS ARCVIEW (ESRI)  37152209-VIEW1  DONGLE ARCGIS ARCVIEW (ESRI)  DONGLE CARIS - NT (HIPS/SIPS)  CW9604665  DONGLE CARIS - NT (HIPS/SIPS)  CW9604869  DONGLE CARIS - NT (HIPS/SIPS)  CW9604871  DONGLE CARIS - NT (HIPS/SIPS)  CW9604872  DONGLE CARIS - NT (HIPS/SIPS)  CW9604873  DONGLE CARIS - NT (HIPS/SIPS)  CW9604874  DONGLE CARIS - NT (HIPS/SIPS)  CW9604875  DONGLE CARIS - NT (HIPS/SIPS)  CW9604874  DONGLE CARIS - NT (HIPS/SIPS)  CW9604875  DONGLE CARIS - NT (HIPS/SIPS)  CW9604874  DONGLE CARIS - NT (HIPS/SIPS)  CW9604875  DONGLE CARIS - NT (HIPS/SIPS)  CW9604874  DONGLE CARIS - NT (HIPS/SIPS)  CW9604875  DONGLE CARIS - NT (HIPS/SIPS)  CW9604874  DONGLE CARIS - NT (HIPS/SIPS)  CW9604875  DONGLE CARIS - NT (HIPS/SIPS)  CW9604874  DONGLE CARIS - NT (HIPS/SIPS)  CW9604875  DONGLE CARIS - NT (HIPS/SIPS)  CW9604874  DONGLE CARIS - NT (HIPS/SIPS)  CW9604875  DONGLE CARIS - NT (HIPS/SIPS)  CW9604874  DONGLE CARIS - NT (HIPS/SIPS)  CW9604875  DONGLE CARIS - NT (HIPS/SIPS)  CW9604874  DONGLE CARIS - NT (HIPS/SIPS)  CW9604875  DONGLE CARIS - NT (HIPS/SIPS)  CW9604874  DONGLE CARIS - NT (HIPS/SIPS)  CW9605663  DONGLE CARIS - NT (HIPS/SIPS)  CW9605666  DONGLE CARIS - NT (HIPS/SIPS)  CW9605666  DONGLE POS GPS  DONGLE POS GPS  7346  DONGLE POS GPS  7347   | COMPUTER DELL PC (PROCESSING)           | HDS5ZC1         |
| COMPUTER RACKMOUNT PC (FPI-ACQUISITION)  COMPUTER RACKMOUNT PC (FPI-ACQUISITION)  BGR602564  COMPUTER RACKMOUNT PC (FPI-ACQUISITION)  BGR602603  COMPUTER RACKMOUNT PC (FPI-ACQUISITION)  BGR602604  COMPUTER RACKMOUNT PC (FPI-ACQUISITION)  BGR602606  COMPUTER RACKMOUNT PC (FPI-ACQUISITION)  BGR602607  COMPUTER RACKMOUNT PC (FPI-ACQUISITION)  BGR602608  DONGLE ARCGIS ARCVIEW (ESRI)  DONGLE CARIS - NT (HIPS/SIPS)  CW9604665  DONGLE CARIS - NT (HIPS/SIPS)  CW9604869  DONGLE CARIS - NT (HIPS/SIPS)  CW9604871  DONGLE CARIS - NT (HIPS/SIPS)  CW9604872  DONGLE CARIS - NT (HIPS/SIPS)  CW9604873  DONGLE CARIS - NT (HIPS/SIPS)  CW9604894  DONGLE CARIS - NT (HIPS/SIPS)  CW9604894  DONGLE CARIS - NT (HIPS/SIPS)  CW9605328  DONGLE CARIS - NT (HIPS/SIPS)  CW9605663  DONGLE CARIS - NT (HIPS/SIPS)  CW9605666  DONGLE POS GPS  4375  DONGLE POS GPS  DONGLE POS GPS  T346  DONGLE POS GPS  T347  | COMPUTER RACKMOUNT (MVP)                | 874E50040A10050 |
| COMPUTER RACKMOUNT PC (FPI-ACQUISITION)  COMPUTER RACKMOUNT PC (FPI-ACQUISITION)  BGR602603  COMPUTER RACKMOUNT PC (FPI-ACQUISITION)  BGR602604  COMPUTER RACKMOUNT PC (FPI-ACQUISITION)  BGR602606  COMPUTER RACKMOUNT PC (FPI-ACQUISITION)  BGR602607  COMPUTER RACKMOUNT PC (FPI-ACQUISITION)  BGR602608  DONGLE ARCGIS ARCVIEW (ESRI)  DONGLE CARIS - NT (HIPS/SIPS)  CW9604665  DONGLE CARIS - NT (HIPS/SIPS)  CW9604869  DONGLE CARIS - NT (HIPS/SIPS)  CW9604871  DONGLE CARIS - NT (HIPS/SIPS)  CW9604872  DONGLE CARIS - NT (HIPS/SIPS)  CW9604873  DONGLE CARIS - NT (HIPS/SIPS)  CW9604894  DONGLE CARIS - NT (HIPS/SIPS)  CW9605328  DONGLE CARIS - NT (HIPS/SIPS)  CW9605663  DONGLE CARIS - NT (HIPS/SIPS)  CW9605666  DONGLE POS GPS  4375  DONGLE POS GPS  DONGLE POS GPS  7346  DONGLE POS GPS  7347  | COMPUTER RACKMOUNT PC (FPI-ACQUISITION) | BGR602498       |
| COMPUTER RACKMOUNT PC (FPI-ACQUISITION)  COMPUTER RACKMOUNT PC (FPI-ACQUISITION)  BGR602604  COMPUTER RACKMOUNT PC (FPI-ACQUISITION)  BGR602606  COMPUTER RACKMOUNT PC (FPI-ACQUISITION)  BGR602607  COMPUTER RACKMOUNT PC (FPI-ACQUISITION)  BGR602608  DONGLE ARCGIS ARCVIEW (ESRI)  DONGLE CARIS - NT (HIPS/SIPS)  CW9604665  DONGLE CARIS - NT (HIPS/SIPS)  CW9604869  DONGLE CARIS - NT (HIPS/SIPS)  CW9604871  DONGLE CARIS - NT (HIPS/SIPS)  CW9604872  DONGLE CARIS - NT (HIPS/SIPS)  CW9604873  DONGLE CARIS - NT (HIPS/SIPS)  CW9604894  DONGLE CARIS - NT (HIPS/SIPS)  CW9605663  DONGLE CARIS - NT (HIPS/SIPS)  CW9605666  DONGLE POS GPS  4915  DONGLE POS GPS  7346  DONGLE POS GPS  7347  | COMPUTER RACKMOUNT PC (FPI-ACQUISITION) | BGR602562       |
| COMPUTER RACKMOUNT PC (FPI-ACQUISITION)  COMPUTER RACKMOUNT PC (FPI-ACQUISITION)  BGR602606  COMPUTER RACKMOUNT PC (FPI-ACQUISITION)  BGR602607  COMPUTER RACKMOUNT PC (FPI-ACQUISITION)  BGR602608  DONGLE ARCGIS ARCVIEW (ESRI)  DONGLE CARIS - NT (HIPS/SIPS)  CW9604665  DONGLE CARIS - NT (HIPS/SIPS)  CW9604869  DONGLE CARIS - NT (HIPS/SIPS)  CW9604871  DONGLE CARIS - NT (HIPS/SIPS)  CW9604872  DONGLE CARIS - NT (HIPS/SIPS)  CW9604873  DONGLE CARIS - NT (HIPS/SIPS)  CW9604894  DONGLE CARIS - NT (HIPS/SIPS)  CW9605663  DONGLE CARIS - NT (HIPS/SIPS)  CW9605666  DONGLE POS GPS  4915  DONGLE POS GPS  7346  DONGLE POS GPS  7347  | COMPUTER RACKMOUNT PC (FPI-ACQUISITION) | BGR602564       |
| COMPUTER RACKMOUNT PC (FPI-ACQUISITION)  COMPUTER RACKMOUNT PC (FPI-ACQUISITION)  BGR602607  COMPUTER RACKMOUNT PC (FPI-ACQUISITION)  BGR602608  DONGLE ARCGIS ARCVIEW (ESRI)  DONGLE CARIS - NT (HIPS/SIPS)  CW9604665  DONGLE CARIS - NT (HIPS/SIPS)  CW9604869  DONGLE CARIS - NT (HIPS/SIPS)  CW9604871  DONGLE CARIS - NT (HIPS/SIPS)  CW9604872  DONGLE CARIS - NT (HIPS/SIPS)  CW9604873  DONGLE CARIS - NT (HIPS/SIPS)  CW9604894  DONGLE CARIS - NT (HIPS/SIPS)  CW9605663  DONGLE CARIS - NT (HIPS/SIPS)  CW9605666  DONGLE POS GPS  4915  DONGLE POS GPS  DONGLE POS GPS  7346  DONGLE POS GPS  7347  | COMPUTER RACKMOUNT PC (FPI-ACQUISITION) | BGR602603       |
| COMPUTER RACKMOUNT PC (FPI-ACQUISITION)  COMPUTER RACKMOUNT PC (FPI-ACQUISITION)  BGR602608  DONGLE ARCGIS ARCVIEW (ESRI)  DONGLE CARIS - NT (HIPS/SIPS)  CW9604665  DONGLE CARIS - NT (HIPS/SIPS)  CW9604869  DONGLE CARIS - NT (HIPS/SIPS)  CW9604871  DONGLE CARIS - NT (HIPS/SIPS)  CW9604872  DONGLE CARIS - NT (HIPS/SIPS)  CW9604873  DONGLE CARIS - NT (HIPS/SIPS)  CW9604894  DONGLE CARIS - NT (HIPS/SIPS)  CW9605663  DONGLE CARIS - NT (HIPS/SIPS)  CW9605666  DONGLE POS GPS  4096  DONGLE POS GPS  4915  DONGLE POS GPS  DONGLE POS GPS  7346  DONGLE POS GPS  7347  | COMPUTER RACKMOUNT PC (FPI-ACQUISITION) | BGR602604       |
| COMPUTER RACKMOUNT PC (FPI-ACQUISITION)  DONGLE ARCGIS ARCVIEW (ESRI)  DONGLE CARIS - NT (HIPS/SIPS)  DONGLE CARIS - NT (HIPS/SIPS)  DONGLE CARIS - NT (HIPS/SIPS)  CW9604869  DONGLE CARIS - NT (HIPS/SIPS)  CW9604871  DONGLE CARIS - NT (HIPS/SIPS)  CW9604872  DONGLE CARIS - NT (HIPS/SIPS)  CW9604873  DONGLE CARIS - NT (HIPS/SIPS)  CW9604894  DONGLE CARIS - NT (HIPS/SIPS)  CW9605328  DONGLE CARIS - NT (HIPS/SIPS)  CW9605663  DONGLE CARIS - NT (HIPS/SIPS)  CW9605666  DONGLE CARIS - NT (HIPS/SIPS)  CW9605666  DONGLE CARIS - NT (HIPS/SIPS)  CW9605666  DONGLE CARIS - NT (HIPS/SIPS)  DONGLE CARIS - NT (HIPS/SIPS)  CW9605666  DONGLE POS GPS  4096  DONGLE POS GPS  4915  DONGLE POS GPS  DONGLE POS GPS  7346  DONGLE POS GPS  7347   | COMPUTER RACKMOUNT PC (FPI-ACQUISITION) | BGR602606       |
| DONGLE ARCGIS ARCVIEW (ESRI)       37114247-VIEW3         DONGLE ARCGIS ARCVIEW (ESRI)       37150457         DONGLE ARCGIS ARCVIEW (ESRI)       37152209-VIEW1         DONGLE ARCGIS ARCVIEW (ESRI)       37152209-VIEW1         DONGLE CARIS - NT (HIPS/SIPS)       CW9604665         DONGLE CARIS - NT (HIPS/SIPS)       CW9604705         DONGLE CARIS - NT (HIPS/SIPS)       CW9604869         DONGLE CARIS - NT (HIPS/SIPS)       CW9604871         DONGLE CARIS - NT (HIPS/SIPS)       CW9604872         DONGLE CARIS - NT (HIPS/SIPS)       CW9604873         DONGLE CARIS - NT (HIPS/SIPS)       CW9604894         DONGLE CARIS - NT (HIPS/SIPS)       CW9605328         DONGLE CARIS - NT (HIPS/SIPS)       CW9605663         DONGLE CARIS - NT (HIPS/SIPS)       CW9605666         DONGLE C-MAP       ET0002         DONGLE POS GPS       4096         DONGLE POS GPS       4915         DONGLE POS GPS       5049         DONGLE POS GPS       7346         DONGLE POS GPS       7347  | COMPUTER RACKMOUNT PC (FPI-ACQUISITION) | BGR602607       |
| DONGLE ARCGIS ARCVIEW (ESRI)       37114247-VIEW4         DONGLE ARCGIS ARCVIEW (ESRI)       37150457         DONGLE ARCGIS ARCVIEW (ESRI)       37152209-VIEW1         DONGLE CARIS - NT (HIPS/SIPS)       CW9604665         DONGLE CARIS - NT (HIPS/SIPS)       CW9604705         DONGLE CARIS - NT (HIPS/SIPS)       CW9604869         DONGLE CARIS - NT (HIPS/SIPS)       CW9604871         DONGLE CARIS - NT (HIPS/SIPS)       CW9604872         DONGLE CARIS - NT (HIPS/SIPS)       CW9604873         DONGLE CARIS - NT (HIPS/SIPS)       CW9605328         DONGLE CARIS - NT (HIPS/SIPS)       CW9605663         DONGLE CARIS - NT (HIPS/SIPS)       CW9605666         DONGLE CARIS - NT (HIPS/SIPS)       CW9605666         DONGLE POS GPS       4096         DONGLE POS GPS       4915         DONGLE POS GPS       5049         DONGLE POS GPS       7346         DONGLE POS GPS       7347  | COMPUTER RACKMOUNT PC (FPI-ACQUISITION) | BGR602608       |
| DONGLE ARCGIS ARCVIEW (ESRI)       37150457         DONGLE ARCGIS ARCVIEW (ESRI)       37152209-VIEW1         DONGLE CARIS - NT (HIPS/SIPS)       CW9604665         DONGLE CARIS - NT (HIPS/SIPS)       CW9604705         DONGLE CARIS - NT (HIPS/SIPS)       CW9604869         DONGLE CARIS - NT (HIPS/SIPS)       CW9604871         DONGLE CARIS - NT (HIPS/SIPS)       CW9604872         DONGLE CARIS - NT (HIPS/SIPS)       CW9604873         DONGLE CARIS - NT (HIPS/SIPS)       CW9605328         DONGLE CARIS - NT (HIPS/SIPS)       CW9605663         DONGLE CARIS - NT (HIPS/SIPS)       CW9605666         DONGLE C-MAP       ET0002         DONGLE POS GPS       4096         DONGLE POS GPS       4915         DONGLE POS GPS       5049         DONGLE POS GPS       7346         DONGLE POS GPS       7347  | DONGLE ARCGIS ARCVIEW (ESRI)            | 37114247-VIEW3  |
| DONGLE ARCGIS ARCVIEW (ESRI)  DONGLE CARIS - NT (HIPS/SIPS)  CW9604665  CW9604705  CW9604869  CW9604871  CW9604871  DONGLE CARIS - NT (HIPS/SIPS)  CW9604872  DONGLE CARIS - NT (HIPS/SIPS)  CW9604873  DONGLE CARIS - NT (HIPS/SIPS)  CW9604873  DONGLE CARIS - NT (HIPS/SIPS)  CW9604894  DONGLE CARIS - NT (HIPS/SIPS)  CW9605328  DONGLE CARIS - NT (HIPS/SIPS)  CW9605663  DONGLE CARIS - NT (HIPS/SIPS)  CW9605666  DONGLE CARIS - NT (HIPS/SIPS)  CW9605666  DONGLE CARIS - NT (HIPS/SIPS)  CW9605666  DONGLE POS GPS  4096  DONGLE POS GPS  4096  DONGLE POS GPS  5049  DONGLE POS GPS  7346  DONGLE POS GPS  7347   | DONGLE ARCGIS ARCVIEW (ESRI)            | 37114247-VIEW4  |
| DONGLE CARIS - NT (HIPS/SIPS)         CW9604665           DONGLE CARIS - NT (HIPS/SIPS)         CW9604705           DONGLE CARIS - NT (HIPS/SIPS)         CW9604869           DONGLE CARIS - NT (HIPS/SIPS)         CW9604871           DONGLE CARIS - NT (HIPS/SIPS)         CW9604872           DONGLE CARIS - NT (HIPS/SIPS)         CW9604873           DONGLE CARIS - NT (HIPS/SIPS)         CW9604894           DONGLE CARIS - NT (HIPS/SIPS)         CW9605328           DONGLE CARIS - NT (HIPS/SIPS)         CW9605663           DONGLE CARIS - NT (HIPS/SIPS)         CW9605666           DONGLE POS GPS         4096           DONGLE POS GPS         4915           DONGLE POS GPS         5049           DONGLE POS GPS         7346           DONGLE POS GPS         7347  | DONGLE ARCGIS ARCVIEW (ESRI)            | 37150457        |
| DONGLE CARIS - NT (HIPS/SIPS)  DONGLE CARIS - NT (HIPS/SIPS)  CW9604869  DONGLE CARIS - NT (HIPS/SIPS)  CW9604871  DONGLE CARIS - NT (HIPS/SIPS)  CW9604872  DONGLE CARIS - NT (HIPS/SIPS)  CW9604873  DONGLE CARIS - NT (HIPS/SIPS)  CW9604894  DONGLE CARIS - NT (HIPS/SIPS)  CW9605328  DONGLE CARIS - NT (HIPS/SIPS)  CW9605663  DONGLE CARIS - NT (HIPS/SIPS)  CW9605666  DONGLE CARIS - NT (HIPS/SIPS)  CW9605666  DONGLE POS GPS  4096  DONGLE POS GPS  4375  DONGLE POS GPS  5049  DONGLE POS GPS  7346  DONGLE POS GPS  7347  | DONGLE ARCGIS ARCVIEW (ESRI)            | 37152209-VIEW1  |
| DONGLE CARIS - NT (HIPS/SIPS)         CW9604869           DONGLE CARIS - NT (HIPS/SIPS)         CW9604871           DONGLE CARIS - NT (HIPS/SIPS)         CW9604872           DONGLE CARIS - NT (HIPS/SIPS)         CW9604873           DONGLE CARIS - NT (HIPS/SIPS)         CW9604894           DONGLE CARIS - NT (HIPS/SIPS)         CW9605328           DONGLE CARIS - NT (HIPS/SIPS)         CW9605663           DONGLE CARIS - NT (HIPS/SIPS)         CW9605666           DONGLE POS GPS         4096           DONGLE POS GPS         4375           DONGLE POS GPS         4915           DONGLE POS GPS         5049           DONGLE POS GPS         7346           DONGLE POS GPS         7347  | DONGLE CARIS - NT (HIPS/SIPS)           | CW9604665       |
| DONGLE CARIS - NT (HIPS/SIPS)  CW9604871  DONGLE CARIS - NT (HIPS/SIPS)  CW9604873  DONGLE CARIS - NT (HIPS/SIPS)  CW9604894  DONGLE CARIS - NT (HIPS/SIPS)  CW9605328  DONGLE CARIS - NT (HIPS/SIPS)  CW9605663  DONGLE CARIS - NT (HIPS/SIPS)  CW9605666  DONGLE CARIS - NT (HIPS/SIPS)  CW9605666  DONGLE C-MAP  ET0002  DONGLE POS GPS  4096  DONGLE POS GPS  4375  DONGLE POS GPS  5049  DONGLE POS GPS  7346  DONGLE POS GPS  7347   | DONGLE CARIS - NT (HIPS/SIPS)           | CW9604705       |
| DONGLE CARIS - NT (HIPS/SIPS)  CW9604872  DONGLE CARIS - NT (HIPS/SIPS)  CW9604894  DONGLE CARIS - NT (HIPS/SIPS)  CW9605328  DONGLE CARIS - NT (HIPS/SIPS)  CW9605663  DONGLE CARIS - NT (HIPS/SIPS)  CW9605666  DONGLE CARIS - NT (HIPS/SIPS)  CW9605666  DONGLE C-MAP  ET0002  DONGLE POS GPS  4096  DONGLE POS GPS  4375  DONGLE POS GPS  4915  DONGLE POS GPS  5049  DONGLE POS GPS  7346  DONGLE POS GPS  7347   | DONGLE CARIS - NT (HIPS/SIPS)           | CW9604869       |
| DONGLE CARIS - NT (HIPS/SIPS)  DONGLE CARIS - NT (HIPS/SIPS)  CW9604894  DONGLE CARIS - NT (HIPS/SIPS)  CW9605328  DONGLE CARIS - NT (HIPS/SIPS)  CW9605663  DONGLE CARIS - NT (HIPS/SIPS)  CW9605666  DONGLE C-MAP  ET0002  DONGLE POS GPS  4096  DONGLE POS GPS  4375  DONGLE POS GPS  4915  DONGLE POS GPS  5049  DONGLE POS GPS  7346  DONGLE POS GPS  7347  | DONGLE CARIS - NT (HIPS/SIPS)           | CW9604871       |
| DONGLE CARIS - NT (HIPS/SIPS)  DONGLE CARIS - NT (HIPS/SIPS)  CW9605328  DONGLE CARIS - NT (HIPS/SIPS)  CW9605663  DONGLE CARIS - NT (HIPS/SIPS)  CW9605666  DONGLE C-MAP  ET0002  DONGLE POS GPS  4096  DONGLE POS GPS  4375  DONGLE POS GPS  4915  DONGLE POS GPS  5049  DONGLE POS GPS  7346  DONGLE POS GPS  7347  | DONGLE CARIS - NT (HIPS/SIPS)           | CW9604872       |
| DONGLE CARIS - NT (HIPS/SIPS)         CW9605328           DONGLE CARIS - NT (HIPS/SIPS)         CW9605663           DONGLE CARIS - NT (HIPS/SIPS)         CW9605666           DONGLE C-MAP         ET0002           DONGLE POS GPS         4096           DONGLE POS GPS         4375           DONGLE POS GPS         4915           DONGLE POS GPS         5049           DONGLE POS GPS         7346           DONGLE POS GPS         7347  | DONGLE CARIS - NT (HIPS/SIPS)           | CW9604873       |
| DONGLE CARIS - NT (HIPS/SIPS)         CW9605663           DONGLE CARIS - NT (HIPS/SIPS)         CW9605666           DONGLE C-MAP         ET0002           DONGLE POS GPS         4096           DONGLE POS GPS         4375           DONGLE POS GPS         4915           DONGLE POS GPS         5049           DONGLE POS GPS         7346           DONGLE POS GPS         7347  | DONGLE CARIS - NT (HIPS/SIPS)           | CW9604894       |
| DONGLE CARIS - NT (HIPS/SIPS)         CW9605666           DONGLE C-MAP         ET0002           DONGLE POS GPS         4096           DONGLE POS GPS         4375           DONGLE POS GPS         4915           DONGLE POS GPS         5049           DONGLE POS GPS         7346           DONGLE POS GPS         7347  | DONGLE CARIS - NT (HIPS/SIPS)           | CW9605328       |
| DONGLE C-MAP         ET0002           DONGLE POS GPS         4096           DONGLE POS GPS         4375           DONGLE POS GPS         4915           DONGLE POS GPS         5049           DONGLE POS GPS         7346           DONGLE POS GPS         7347  | DONGLE CARIS - NT (HIPS/SIPS)           | CW9605663       |
| DONGLE POS GPS       4096         DONGLE POS GPS       4375         DONGLE POS GPS       4915         DONGLE POS GPS       5049         DONGLE POS GPS       7346         DONGLE POS GPS       7347  | DONGLE CARIS - NT (HIPS/SIPS)           | CW9605666       |
| DONGLE POS GPS 4375  DONGLE POS GPS 4915  DONGLE POS GPS 5049  DONGLE POS GPS 7346  DONGLE POS GPS 7347  | DONGLE C-MAP                            | ET0002          |
| DONGLE POS GPS 4915  DONGLE POS GPS 5049  DONGLE POS GPS 7346  DONGLE POS GPS 7347   | DONGLE POS GPS                          | 4096            |
| DONGLE POS GPS 5049  DONGLE POS GPS 7346  DONGLE POS GPS 7347  | DONGLE POS GPS                          | 4375            |
| DONGLE POS GPS 7346 DONGLE POS GPS 7347  | DONGLE POS GPS                          | 4915            |
| DONGLE POS GPS 7347  | DONGLE POS GPS                          | 5049            |
|  | DONGLE POS GPS                          | 7346            |
| DONGLE POS PAC 2061  | DONGLE POS GPS                          | 7347            |
|  | DONGLE POS PAC                          | 2061            |



| ONGLE POS PAC 225 ONGLE POS PAC 495 | 0-870<br>7-865<br>-1740<br>-1734<br>10750<br>0369U |
|-------------------------------------|--|
| ONGLE POS PAC 495                   | -1740<br>-1734<br>10750<br>0369U                   |
|                                     | -1734<br>10750<br>0369U                            |
| ONGLE POS PAC 496                   | 10750<br>0369U                                     |
|                                     | 0369U  |
| ONGLE QT-MODELER SRB                |  |
| ONGLE WINFROG 310                   | 0375U  |
| ONGLE WINFROG 310                   | 33.33  |
| ONGLE WINFROG 310                   | 0429U  |
| ONGLE WINFROG 310                   | 0433U  |
| ONGLE WINFROG 310                   | 0442U  |
| THENET TELEMETRY , FROGLINK I/O BGR | R602410  |
| ENERATOR >3000W EZG                 | F-1194681  |
| PS ANTENNA L1/L2 125                | 61426  |
| PS ANTENNA L1/L2 125                | 61441  |
| PS ANTENNA L1/L2 126                | 97293  |
| PS ANTENNA L1/L2 600                | 01982  |
| PS ANTENNA L1/L2 600                | 08160  |
| PS ANTENNA L1/L2 601                | 24972  |
| PS ANTENNA L1/L2 601                | 25052  |
| PS ANTENNA L1/L2 601                | 25232  |
| PS ANTENNA L1/L2 601                | 86871  |
| PS ANTENNA L1/L2 601                | 87495  |
| PS ANTENNA L1/L2 STARFIX SPOT 189   |  |
| PS ANTENNA L1/L2 STARFIX SPOT 190   |  |
| PS ANTENNA L1/L2 STARFIX SPOT 191   |  |
| PS ANTENNA L1/L2 STARFIX SPOT 302   | 20334  |
| PS ANTENNA L1/L2 STARFIX SPOT BGR   | R602321  |
| PS ANTENNA L1/L2 STARFIX SPOT NZT   | 7070200047   |
| PS ANTENNA L1/L2 STARFIX SPOT NZT   | 7070200049   |
| PS ANTENNA L1/L2 STARFIX SPOT NZT   | 707420009  |
| PS ANTENNA L1/L2 STARFIX SPOT NZT   | 707420011  |
| PS BEACON ANTENNA CSI MBL-3 003     | 7-7035-0002  |
| PS BEACON ANTENNA CSI MBL-3 982     | 7-1866-0004  |
| PS BEACON ANTENNA CSI MBL-3 983     | 4-2211-0003  |
| PS BEACON ANTENNA CSI MBL-3 984     | 5-2643-0001  |
| PS CSI CDA ANTENNA 063              | 4-31116-0022                                       |
| PS CSI CDA ANTENNA 064              | 0-31662-0017                                       |
| PS CSI CDA ANTENNA 064              | 0-31662-0020                                       |
| PS CSI CDA ANTENNA 074              | 8-5628-0078  |



| GPS CSI CDA ANTENNA                          | 0748-5628-0160  |
|--|-----------------|
| GPS CSI CDA ANTENNA                          | 0748-5628-0162  |
| GPS CSI MBX-3 COASTGUARD RECEIVER            | 0042-7227-0001  |
| GPS CSI MBX-3 COASTGUARD RECEIVER            | 0314-11467-0001 |
| GPS CSI MBX-3 COASTGUARD RECEIVER            | 9827-1866-0002  |
| GPS CSI MBX-3 COASTGUARD RECEIVER            | 9833-2166-0001  |
| GPS CSI MBX-3 COASTGUARD RECEIVER            | 9834-2211-0001  |
| GPS CSI MBX-3 COASTGUARD RECEIVER            | 9834-2211-0002  |
| GPS CSI MBX-3 COASTGUARD RECEIVER            | 9913-3442-0001  |
| GPS CSI MBX-3 COASTGUARD RECEIVER            | 9920-3754-0001  |
| GPS RECEIVER L1/L2 STARFIX XP/HP             | 0225108640      |
| GPS RECEIVER L1/L2 STARFIX XP/HP             | 0225108XXX      |
| GPS RECEIVER L1/L2 STARFIX XP/HP             | NBV07080024     |
| GPS RECEIVER L1/L2 STARFIX XP/HP             | NBV07120002     |
| GPS RECEIVER L1/L2 STARFIX XP/HP             | NBV07120004     |
| GPS RECEIVER L1/L2 STARFIX XP/HP             | NBV07120016     |
| GPS RECEIVER L1/L2 STARFIX XP/HP             | NBVO7080003     |
| LAPTOP PC                                    | BH5GD81         |
| LAPTOP PC                                    | GH4GD81         |
| LAPTOP PC                                    | hb2pbg1         |
| NETWORK ATTACHED STORAGE                     | 30012668        |
| NETWORK ATTACHED STORAGE                     | 30012669        |
| NETWORK ATTACHED STORAGE                     | NA000000413215  |
| NETWORK ATTACHED STORAGE                     | SHU444430019825 |
| NETWORK ATTACHED STORAGE (SMART) NETAPP 3050 | JW000000071173  |
| NETWORK HUB/SWITCH 8 PORT MANAGED            | FOC1229U620     |
| NETWORK HUB/SWITCH 8 PORT MANAGED            | FOC1234U1WQ     |
| PLOTTER A0 75X                               | SG12M2205X      |
| PRINTER COLOR INKJET                         | sg17k8300pdh    |
| PRINTER LASER                                | CNJC84X04G      |
| PRISM  | BGR602576       |
| PRISM  | BGR602578       |
| PRISM  | BGR602594       |
| RESON NAVISOUND SVP 70                       | 2007073         |
| RESON NAVISOUND SVP 70                       | 4506001         |
| RESON SEABAT 7125 200KHZ PROJECTOR           | 0408003         |
| RESON SEABAT 7125 200KHZ PROJECTOR           | 2506008         |
| RESON SEABAT 7125 200KHZ PROJECTOR           | 2506015         |
| RESON SEABAT 7125 200KHZ PROJECTOR           | 4605048         |
| RESON SEABAT 7125 400KHZ PROJECTOR           | 5006392         |
|  |                 |



| RESON SEABAT 7125 400KHZ PROJECTOR  | 5006396        |
|-------------------------------------|----------------|
| RESON SEABAT 7125 RECEIVE ARRAY     | 2507038        |
| RESON SEABAT 7125 RECEIVE ARRAY     | 4107007        |
| RESON SEABAT 71-P LCU               | 1515004        |
| RESON SEABAT 71-P LCU               | 1515008        |
| RESON SEABAT 71-P PROCESSOR         | 4707082        |
| RESON SEABAT 71-P PROCESSOR         | 4707090        |
| RESON SEABAT 8111 RECEIVER ARRAY    | 3402015        |
| RESON SEABAT 8111 TRANSCEIVER       | 23745          |
| RESON SEABAT 8111 TRANSCEIVER       | 37157          |
| RESON SEABAT 8111 TRANSMIT ARRAY    | 2104019        |
| RESON SEABAT 8125 TRANSDUCER        | 0802100        |
| RESON SEABAT OVERSIDE MOUNT (SMALL) | 121945         |
| RESON SEABAT PROCESSOR RESON 81-P   | 23279          |
| RESON SEABAT PROCESSOR RESON 81-P   | 34545          |
| RESON SEABAT PROCESSOR RESON 81-P   | 36746          |
| RESON SVP-C TOPSIDE (8125)          | 74548          |
| SLIP RING IEC                       | 3259-0601      |
| SLIP RING IEC                       | 4101-1297-0702 |
| SLIP RING IEC                       | 4103-0000-0702 |
| SLIP RING IEC                       | 9-25-87-K714   |
| TOTAL STATION SOKKIA                | D21828         |
| TRIBRACH                            | BGR124179      |
| TRIBRACH                            | BGR124180      |
| TRIBRACH                            | BGR602073      |
| TRIBRACH                            | BGR602584      |
| WINCH HYDRAULIC MEDIUM / SMALL TOW  | BGR122174      |
|                                     |                |



#### **Software**

Fugro Pelagos Winfrog v3.08.23
Fugro Pelagos MBSurvey Tools v2.00.11.00
CARIS HIPS/SIPS v6.1 (w/ Service Pack 2, Hotfixes 1-4)
CARIS Notebook v3.0 (w/ Service Pack 1, Hotfixes 1-2)
ESRI ArcGIS v9.3
Applanix POSMV V4 Controller v3
Applanix POSPac 4.3 and POSPac MMS 5.1 (w/ Service Pack 1)
IVS Fledermaus v6.5.1
NOAA Chart Re-projector v2.0
Nobeltec Tides and Currents v3.5.107
Microsoft Office 2007 Professional
Microsoft Windows XP Professional (w/ Service Pack 3)
Helios Software Solutions Textpad v5.2.0
Irfanview v3.98



#### **Appendix II – Vessel Descriptions**

#### F/V Pacific Star

The F/V Pacific Star (Figure 2), a former Bering Sea crab fishing vessel, was modified to accommodate a survey crew, acquisition hardware, and survey launches. Living quarters and office space containers were installed on the back deck. Davits previously used on the R/V Davidson were installed near the aft end of the vessel to lift and deploy the R2 and D2 survey launches. Access doors and infrastructure were built to facilitate access to the launches.

Reson Seabat 7125 and 8111 multibeam sonars were hull mounted near the best estimate of the vessel's center of gravity, approximately midship. A drop keel was attached to the keel and protected the sonar heads forward by a crescent shaped skid (Figure 3). The inertial measurement unit (IMU) accelerometer package for a POSMV was installed inside the hull almost directly above the Reson 7125.

**Table 15 - Vessel Specifications (Pacific Star)** 

| SURVEY LAUNCH        |   |  |
|----------------------|---|--|
| F/V PACIFIC STAR     |   |  |
| Owner                | Pacific Star Fisheries, LLC                                 |  |
| Official Number      | 556510  |  |
| Length               | 162'  |  |
| Breadth              | 38'   |  |
| Depth                | 14'   |  |
| Max Draft            | 16'   |  |
| BHP Main Engines     | 3,000 combined BHP (1500 ea).;<br>Two Electromotive Diesels |  |
| Gross Tonnage (US)   | 194   |  |
| Fresh Water Capacity | 24,399 Gallons  |  |
| Fuel Capacity        | 90,112 Gallons  |  |





Figure 1 – F/V Pacific Star



Figure 2 – F/V Pacific Star Office Containers





Figure 3 – F/V Pacific Star Davit Launch System



Figure 4 – F/V Pacific Star Drop Keel with 7125 and 8111 Sonar Heads



Two Trimble L1/L2 antennas were mounted above and forward from the sonars on the vessel radio mast. Offset 3.4 meters port-starboard from each other, these provided GPS data to the POSMV for position, attitude, and heading computations. The port side antenna functioned as the POSMV master antenna; the starboard side antenna functioned as the POSMV secondary.

A Brooks Ocean MVP-30 system using an AML Smart Probe was installed and used off the stern to collect sound velocity profiles in shallow water. An AML Smart Probe with on a standard winch setup was used off the stern for deeper water and as a backup to the MVP-30.

Draft measurement tabs were installed at convenient measurement stations on both the port and starboard sides of the vessel, in line with the CRP and Reson 7125.

Offset values for the CRP to the sonar and waterline were applied to the data in CARIS HIPS as specified in the HIPS vessel file (HVF). Offsets between the GPS antennas and the CRP were applied internally by the POSMV by entering a GPS lever arm offset. Vessel offsets used are shown in the offset diagram below.



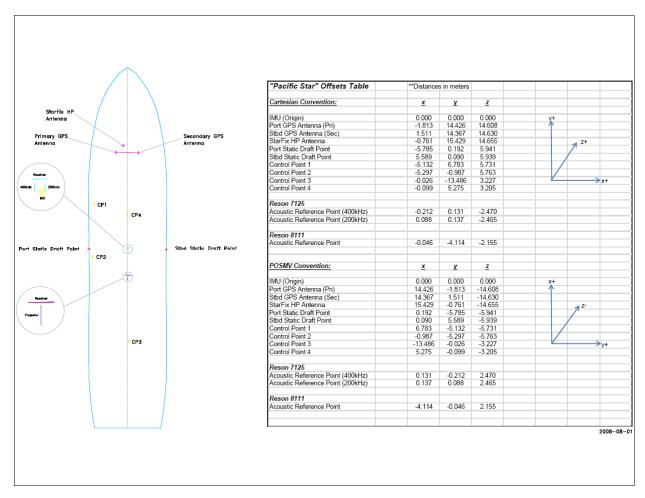


Figure 5 - Pacific Star Offset Diagram



## R/V R2

The R/V R2 (Figure 6), a Pacific Star launch, was modified to accommodate a survey crew and acquisition hardware. The keel was cut just aft of mid-ship and Reson 7125 multibeam sonar was installed. A conical cowling protected the sonar head forward and aft by a crescent shaped skid (Figure 8). The accelerometer package for a POS/MV was mounted in the hull of the vessel just over the 7125 multibeam transducer head.

Two Trimble L1/L2 antennas were mounted above the 7125 and accelerometer for positioning and heading (Figure 7). The two POS/MV antennas were offset 1.0m to the port and starboard. The port side antenna (L1/L2) functioned as the POS/MV master antenna; the starboard side antenna functioned as the POS/MV secondary.

The AML Smart Probe SV&P sensors were deployed from an A-Frame on the stern using a small hydraulic winch.

Offset values were applied to the data in CARIS HIPS as specified in the vessel configuration file (VCF). Vessel offsets used are shown in the following table. Note that the VCF does not contain navigation offsets because the position provided by the POS/MV is already corrected to the CRP.

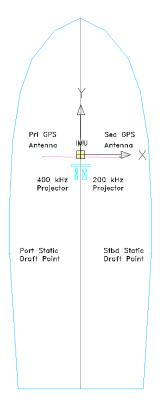
**Table 16 - Vessel Specifications (R2)** 

| Survey Launch    | R2                             |
|------------------|--------------------------------|
| Official Number  | 623241                         |
| Owner            | Stabbert Maritime Yacht & Ship |
| Year Built       | 1980/1982                      |
| Length           | 28.9 ft                        |
| Beam             | 12 ft                          |
| Draft            | 5.7 ft                         |
| Gross Ton        | 15                             |
| Net Ton          | 13                             |
| Mechanical Power | Caterpillar 3208               |
| Electrical       | Northern Lights                |





Figure 6 - R/V R2



| "R2" Offsets Table                | **Distances in me |        |          |          |      |             |
|-----------------------------------|-------------------|--------|----------|----------|------|-------------|
| Cartesian Convention:             | <u>x</u>          | ¥      | <u>z</u> |          |      |             |
|                                   |                   |        |          | y+       |      |             |
| IMU (Origin)                      | 0.000             | 0.000  | 0.000    | $\wedge$ |      |             |
| Port GPS Antenna (Pri)            | -0.980            | -0.037 | 3.054    |          |      |             |
| Stbd GPS Antenna (Sec)            | 1.022             | -0.066 | 3.027    |          | Z+   |             |
| Port Static Draft Point           | -1.831            | -2.539 | 1.388    |          |      |             |
| Stbd Static Draft Point           | 1.802             | -2.539 | 1.341    | /        |      |             |
| Acoustic Reference Point (400kHz) | -0.120            | -0.495 | -0.679   |          |      | <b>→</b> x+ |
| Acoustic Reference Point (200kHz) | 0.092             | -0.499 | -0.683   |          |      |             |
| POSMV Convention:                 | <u>x</u>          | ¥      | <u>z</u> |          |      |             |
|                                   |                   |        |          | X+       |      |             |
| IMU (Origin)                      | 0.000             | 0.000  | 0.000    | 1        |      |             |
| Port GPS Antenna (Pri)            | -0.037            | -0.980 | -3.054   |          |      |             |
| Stbd GPS Antenna (Sec)            | -0.066            | 1.022  | -3.027   |          | Z-   |             |
| Port Static Draft Point           | -2.539            | -1.831 | -1.388   |          | /    |             |
| Stbd Static Draft Point           | -2.539            | 1.802  | -1.341   |          |      |             |
| Acoustic Reference Point (400kHz) | -0.495            | -0.120 | 0.679    |          |      | <b>→</b> y+ |
| Acoustic Reference Point (200kHz) | -0.499            | 0.092  | 0.683    |          |      |             |
|                                   |                   |        |          |          |      |             |
|                                   |                   |        |          |          | 0.07 | 08-08       |

Figure 7 - R2 Offset Diagram



#### <u>R/V D2</u>

The R/V D2 (Figure 6), a Pacific Star launch, was modified to accommodate a survey crew and acquisition hardware. The keel was cut just aft of mid-ship and Reson 7125 multibeam sonar was installed. A conical cowling protected the sonar head forward and aft by a crescent shaped skid (Figure 8). The accelerometer package for a POS/MV was mounted in the hull of the vessel just over the 7125 multibeam transducer head.

Two Trimble L1/L2 antennas were mounted above the 7125 and accelerometer for positioning and heading (Figure 7). The two POS/MV antennas were offset 1.0m to the port and starboard. The port side antenna (L1/L2) functioned as the POS/MV master antenna; the starboard side antenna functioned as the POS/MV secondary.

The AML Smart Probe SV&P sensors were deployed from an A-Frame on the stern using a small hydraulic winch.

Offset values were applied to the data in CARIS HIPS as specified in the vessel configuration file (VCF). Vessel offsets used are shown in the following table. Note that the VCF does not contain navigation offsets because the position provided by the POS/MV is already corrected to the CRP.

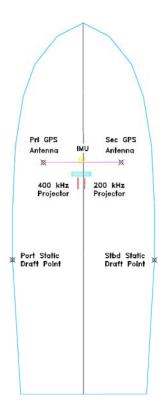


Figure 8 - R/V D2



**Table 17 - Vessel Specifications (D2)** 

| Survey Launch    | D2                             |
|------------------|--------------------------------|
| Official Number  | 647782                         |
| Owner            | Stabbert Maritime Yacht & Ship |
| Year Built       | 1980/1982                      |
| Length           | 28.9 ft                        |
| Beam             | 12 ft                          |
| Draft            | 5.7 ft                         |
| Gross Ton        | 15                             |
| Net Ton          | 13                             |
| Mechanical Power | Caterpillar 3208               |
| Electrical       | Northern Lights                |



| "D2" Of sets Table                | **Distance | s in meters |          |          |      |
|-----------------------------------|------------|-------------|----------|----------|------|
| c rtesian nvention:               | x          | ¥           | <u>z</u> |          |      |
|                                   |            |             |          | y+<br>_∧ |      |
| IMU (Origin)                      | 0.000      | 0.000       | 0.000    | 1        |      |
| Port GPS Antenna (Pri)            | -0.995     | -0.055      | 3.077    |          |      |
| Stbd GPS Antenna (Sec)            | 1.006      | -0.049      | 3.052    |          | z+   |
| Port Static Draft Point           | -1.786     | -2.570      | 1.339    |          |      |
| Stbd Static Draft Point           | 1.860      | -2.575      | 1.280    | /        |      |
| Acoustic Reference Point (400kHz) | -0.105     | -0.597      | -0.741   | /        | >x+  |
| Acoustic Reference Point (200kHz) | 0.066      | -0.601      | -0.745   |          |      |
| Acoustic Reference Point (8125)*  | 0.006      | -0.765      | -0.720   |          |      |
| POSMV Convention:                 | <u>x</u>   | ¥           | <u>z</u> |          |      |
|                                   |            |             |          | x+       |      |
| IMU (Origin)                      | 0.000      | 0.000       | 0.000    | $\wedge$ |      |
| Port GPS Antenna (Pri)            | -0.055     | -0.995      | -3.077   |          |      |
| Stbd GPS Antenna (Sec)            | -0.049     | 1.006       | -3.052   |          | - Z- |
| Port Static Draft Point           | -2.570     | -1.786      | -1.339   |          | /    |
| Stbd Static Draft Point           | -2.575     | 1.860       | -1.280   | /        | 1    |
| Acoustic Reference Point (400kHz) | -0.597     | -0.105      | 0.741    |          | >y+  |
| Acoustic Reference Point (200kHz) | -0.601     | 0.066       | 0.745    |          |      |
| Acoustic Reference Point (8125)*  | -0.765     | 0.006       | 0.720    |          |      |
| * Added Sept. 14/2008             |            |             |          |          |      |

2008-07-25

Figure 9 - D2 Offset Diagram



## R/V Quicksilver

The R/V Quicksilver (Figure 6), was modified to accommodate a survey crew and acquisition hardware. The keel was cut just aft of mid-ship and Reson 7125 multibeam sonar was installed. A conical cowling protected the sonar head forward and aft by a crescent shaped skid (Figure 8). The accelerometer package for a POS/MV was mounted in the hull of the vessel just over the 7125 multibeam transducer head.

For a short period of time on this project two Reson 7125 multibeam sonars were installed and operated in dual head mode. A single head, however, was used during most of the project.

Two Trimble L1/L2 antennas were mounted above the 7125 and accelerometer for positioning and heading (Figure 7). The two POS/MV antennas were offset 1.0m to the port and starboard. The port side antenna (L1/L2) functioned as the POS/MV master antenna; the starboard side antenna functioned as the POS/MV secondary.

A Brooks Ocean MVP-30 system using an AML Smart Probe was installed and used off the stern to collect sound velocity profiles in shallow water. An AML Smart Probe with on a standard winch setup was used off the stern in areas not suitable and as a backup to the MVP-30. Note: The MVP was de-mobbed after H11880 (Sheet F) and transferred to the Pacific Star.

Offset values were applied to the data in CARIS HIPS as specified in the vessel configuration file (VCF). Vessel offsets used are shown in the following table. Note that the VCF does not contain navigation offsets because the position provided by the POS/MV is already corrected to the CRP.

**Table 18 - Vessel Specifications (Quicksilver)** 

| Survey Launch    | R/V Quicksilver  |
|------------------|------------------|
| Official Number  | 947419           |
| Owner            | Marcus Ballweber |
| Year Built       | 1989             |
| Length           | 32 ft            |
| Beam             | 15.5 ft          |
| Draft            | 3 ft             |
| Gross Ton        | 28               |
| Net Ton          | 15               |
| Mechanical Power | 860 hp           |
| Electrical       | 5kW              |






Figure 10 - Quicksilver (Dual 7125) Offset Diagram



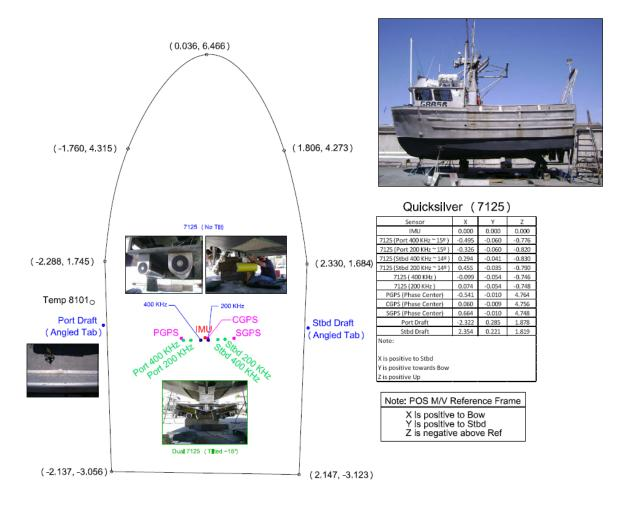


Figure 11 - Quicksilver (Single 7125) Offset Diagram



## R/V Locator

The R/V Locator (Figure 6), was modified to accommodate a survey crew and acquisition hardware. An over-the-side pole mount was fabricated and Reson 7125 multibeam sonar was installed. The accelerometer package for a POS/MV was mounted on the pole directly above the sonar head.

For a short period of time on this project two Reson 7125 multibeam sonars were installed and operated in dual head mode, with each being mounted to either side of the vessel, but were replaced with a single head. Reson 8125 and 8111 sonars were also used during various project phases, on the same pole mount.

Two Trimble L1/L2 antennas were mounted on the multibeam pole and accelerometer for positioning and heading (Figure 7). The two POS/MV antennas were offset 0.5m from each other. The forward antenna (L1/L2) functioned as the POS/MV master antenna; the starboard side antenna functioned as the POS/MV secondary.

The AML Smart Probe SV&P sensors were deployed by hand.

Offset values were applied to the data in CARIS HIPS as specified in the vessel configuration file (VCF). Vessel offsets used are shown in the following table. Note that the VCF does not contain navigation offsets because the position provided by the POS/MV is already corrected to the CRP.

**Table 19 - Vessel Specifications (Locator)** 

| Survey Launch    | R/V Locator            |
|------------------|------------------------|
| Official Number  | CF4540NB               |
| Owner            | Fugro Pelagos, Inc.    |
| Length           | 25 ft                  |
| Beam             | 9.5 ft                 |
| Draft            | 1.5 ft                 |
| Net Ton          | 2                      |
| Mechanical Power | Yamaha 250 HP Outboard |
| Electrical       | 3 kw Generator         |





**Figure 12 - R/V Locator With Pole Mount** 



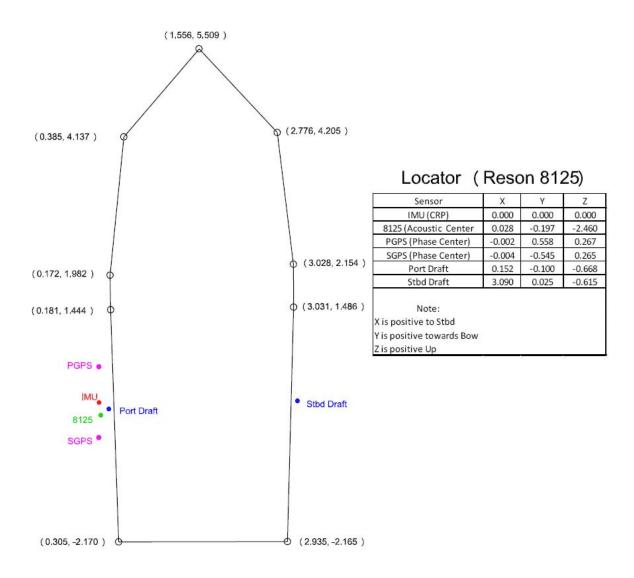


Figure 13 - Locator (8125) Offset Diagram

In addition to the Reson 8125, Locator was equipped an 8111, single 7125, and dual 7125 at difference phases of the survey. Offsets are the same as above, with exception of the acoustic centers, shown in the following table.



# **Table 20 - Additional Locator Offsets**

| Acoustic Center   | X      | Y      | Z      |
|-------------------|--------|--------|--------|
| 8111              | 0.000  | -0.226 | -2.196 |
| 7125 200 (Single) | 1.492  | -0.926 | -1.034 |
| 7125 400 (Single) | -0.091 | -0.061 | -2.559 |
| 7125 Port (Dual)  | -1.704 | -0.922 | -1.066 |
| 7125 Stbd (Dual)  | 1.492  | -0.926 | -1.034 |



# **Appendix III – Calibration Reports**

All Calibration Reports can be found under the Appendix\_III(SVP\_Calibrations) directory.

#### Probe Serial Number / Calibration Document Filename:

- 4431\_Calibration Certificate.pdf
- 4431\_Pressure Calibration.pdf
- 4431\_Sound Velocity Calibration.pdf
- 4656\_Calibration Certificate.pdf
- 4656\_Pressure Calibration.pdf
- 4656\_Sound Velocity Calibration.pdf
- 4703\_Calibration Certificate.pdf
- 4703\_Pressure Calibration.pdf
- 4703\_Sound Velocity Calibration.pdf
- 4820\_Calibration Certificate.pdf
- 4820\_Pressure Calibration.pdf
- 4820\_Sound Velocity Calibration.pdf
- 4966\_Calibration Certificate.pdf
- 4966\_Pressure Calibration.pdf
- 4966\_Sound Velocity Calibration.pdf
- 5282\_Calibration Certificate.pdf
- 5282\_Pressure Calibration.pdf
- 5282\_Sound Velocity Calibration.pdf
- 5283\_Calibration Certificate.pdf
- 5283\_Pressure Calibration.pdf
- 5283\_Sound Velocity Calibration.pdf
- 5284\_Calibration Certificate.pdf
- 5284\_Pressure Calibration.pdf
- 5284\_Sound Velocity Calibration.pdf
- 5353 Calibration Certificate.pdf
- 5353\_Pressure Calibration.pdf
- 5353 Sound Velocity Calibration.pdf
- 5354\_Calibration Certificate.pdf
- 5354 Pressure Calibration.pdf
- 5354\_Sound Velocity Calibration.pdf
- 7522\_Calibration Certificate.pdf
- 7522\_Pressure Calibration.pdf
- 7522\_Sound Velocity Calibration.pdf
- 7523 Calibration Certificate.pdf
- 7523\_Pressure Calibration.pdf
- 7523\_Sound Velocity Calibration.pdf